HARDY/NEAR NORTHSIDE REDEVELOPMENT AUTHORITY

JOINT MEETING OF THE BOARDS OF DIRECTORS

JANUARY 25, 2021 BOARD PACKET

REINVESTMENT ZONE NUMBER TWENTY-ONE CITY OF HOUSTON, TEXAS

HARDY/NEAR NORTHSIDE REDEVELOPMENT AUTHORITY AND REINVESTMENT ZONE NUMBER TWENTY-ONE, CITY OF HOUSTON, TEXAS NOTICE OF JOINT MEETING

Notice is hereby given that the Board of Directors of the Hardy/Near Northside Redevelopment Authority (the "Authority") and the Board of Directors of the Reinvestment Zone Number Twenty-One, City of Houston, Texas (the "Zone") will hold a joint meeting, open to the public, on **Monday, January 25, 2021, at 9:00 a.m.,** Call-In Number, (346) 248-7799 US (Houston), Meeting ID: 955 1315 9930, Passcode: 557427, and join as a participant to consider, discuss and adopt such orders, resolutions or motions, and take other direct or indirect actions as may be necessary, convenient, or desirable with respect to the following matters:

Meeting can also be attended virtually at:

https://zoom.us/j/95513159930?pwd=MHRrazVNd0FGdUc5ZzVOQjNsazhoUT09 Meeting ID: 955 1315 9930

Passcode: 557427

- 1. Establish quorum and call to order.
- 2. Public comments.
- 3. Approve Minutes from last meeting.
- 4. Financial and bookkeeping matters, including Financial Report including payment of bills.
- 5. Gauge Report on Infrastructure Assessment Study.
- 6. Presentations, reports, or updates from the Directors, consultants, City of Houston Staff, or others regarding development in the Authority and the Zone and implementation of Project Plan and Reinvestment Zone Financing Plan including:
 - a. N.P. White Oak Apartments presentation by Chris Yuko.
 - b. Board/Committee Meeting for Calendar Year 2021,
 - c. Board Committee Member List,
 - d. TML Declarations of Coverage 12/2020-12/2021.

* In accordance with section 418.016 of the Texas Government Code, as amended, the Texas Governor has temporarily suspended various open meeting statutes that require government officials and members of the public to be physically present at a specified meeting location. As a result, governmental entities, such as Hardy Near Northside Redevelopment Authority and Reinvestment Zone Number Twenty-One, City of Houston, are permitted to meet via telephonic meeting. Members of the public are invited to join the telephonic meeting and may make public comments during the public comment portion of the agenda. The Board of Directors meeting packet can be found at https://bracewell.sharefile.com/d-sd6525ef1f9c8452d9a1a3ce992473fdb.

appr

Ralph De Leon Administrator for the Zone

Pursuant to V.T.C.A Government Code, Chapter 551, as amended, the Board of Directors may convene in closed session to receive advice from legal counsel and discuss matters relating to pending or contemplated litigation, personnel matters, gifts and donations, real estate transactions, the deployment, or specific occasions for the implementation of, security personnel or devices and or economic development negotiations.

TAB

THREE

MINUTES OF REGULAR JOINT MEETING OF HARDY/NEAR NORTHSIDE REDEVELOPMENT AUTHORITY

September 28, 2020

The Board of Directors (the "Board") of Hardy/Near Northside Redevelopment Authority (the "Authority") convened in regular session, open to the public, on the 28th day of September 2020, via telephonic communication in accordance with Section 418.016 of the Texas Government Code, as amended, and the roll was called of the duly constituted officers and members of the Board, to-wit:

Edward Reyes	Chair/Investment Officer
Jorge Bustamante	Vice Chair
Sylvia Cavazos	Secretary/
Elia Quiles	Assistant Secretary
Daniel Ortiz	Treasurer
Fernando Zamarripa	Director
Monte Large	Director
Derek St. John	Director

All members of the Board of Directors were present, thus constituting a quorum.

Also present were: Clark Lord and Brenda Presser of Bracewell LLP; Ralph DeLeon of TIFWorks LLC; Tim Applewhite of McCall Gibson Swedlund Barfoot, auditors for the District; Lisa Duffy of the City of Houston; Commissioner Carla Cisneros of Precinct; Muhammed Ali of Gauge Engineering, Melissa Morton of The Morton Accounting Services; Monica Aizpurua of Binkley and Barfield, Inc. There were no members of the public that were present, telephonically, at the meeting.

Whereupon, the meeting was called to order. A copy of the notice of the meeting is attached hereto as Exhibit "A".

ESTABLISH QUORUM; CALL TO ORDER

Director Reyes performed a roll call and noted that a quorum was present. He called the meeting to order.

PUBLIC COMMENTS

Director Reyes opened the meeting for public comments. Commissioner Cisneros greeted the new Board and thanked them for serving on the Board. She discussed opportunities for partners to participate in proposed improvements to the south side of Interstate 45 upon completion of construction. Discussion ensued.

Election of officers

President Reyes recognized Mr. DeLeon who discussed open positions for officers and obtaining signatures for updated signature cards for authorization to sign checks. Director Cavazos nominated herself for Secretary, Director Quiles volunteered for Assistant Secretary, Director Bustamante volunteered for Vice Chair, and Director Ortiz volunteered for Treasurer. No other

nominations were received. Upon motion by Director Reyes, seconded by Director Ortiz, the Board unanimously voted in favor of the slate of officers as follows: Director Bustamante as Vice Chair, Director Cavazos as Secretary, Director Ortiz as Treasurer, and Director Quiles as Assistant Secretary and to delegate signature authority to new members of the Board.

MINUTES OF PREVIOUS MEETINGS

The Board considered approval of the minutes of July 13, 2020. Following discussion, upon a motion made by Director Reyes, seconded by Director Cavazos, the Board voted unanimously to approve the minutes of July 13, 2020.

BOOKKEEPER'S REPORT

Ms. Morton presented the Bookkeeper's report and invoices submitted for payment to the Board for review and approval. A copy of the Bookkeeper's Report is attached as Exhibit "B." Following discussion, upon a motion made by Director Reyes and seconded by Director Bustamante, the Board voted unanimously to approve the Bookkeeper's report, and payment of bills to the persons, for the purposes and in the amounts presented.

Resolution regarding Investment Policy and List of Broker/Dealers

The Board recognized Mr. Lord presented the Investment Policy and List of Broker/Dealers, a copy of which is attached hereto as Exhibit "C". He stated that the Authority is required to review its investment policy and list of qualified brokers on an annual basis and recommended that no changes be made to the Investment Policy at this time. Mr. Lord stated that the list of qualified brokers was updated to reflect any banking changes. Upon a motion brought by Director Cavazos, seconded by Director Ortiz, the Board unanimously voted to adopt the Investment Policy and List of Broker/Dealers and accept the annual disclosure statement of the bookkeeper and investment officer of the Authority, and authorize Bracewell LLP to file the statement with the Texas Ethics Commission.

Disclosure Statement of Bookkeeper/Investment Officer

Mr. Lord next stated that the Board is also required annually to complete a disclosure statement of the investment officer and bookkeeper to note any conflicts with the investments of the Authority's funds. Following discussion, upon a motion made by Director Cavazos, seconded by Director Ortiz, the Board voted unanimously to accept the Disclosure Statements of the Bookkeeper/Investment Officer. A copy of the annual disclosure statement of the bookkeeper and investment officer is attached to these minutes as Exhibit "D".

Mr. Bustamante asked about budgets relating to the City of Houston's Ordinance to which Mr. DeLeon responded regarding the budget preparation and approval the process pursuant to such ordinance. Mr. Bustamante discussed some opportunities for partnership on potential projects. Mr. DeLeon updated the Board on the status of previous work performed by the Authority and TIRZ and opportunities to update the Capital Improvement Project Plan to budget for potential projects when the template is received in first quarter 2020. Discussion ensued regarding parameters for reinstating dormant projects, new projects, and timing to participate in funding partnership opportunities.

APPOVAL OF AUDIT FOR FISCAL YEAR ENDING JUNE 30, 2020

Mr. Applewhite reviewed the draft audit with the Board and requested the Board approve the audit for fiscal year ending June 30, 2020. After review, upon a motion brought by Director Cavazos, seconded by Director Bustamante, the Board unanimously voted to approve the audit and authorize the auditor to forward the final audit to the Comptroller's Office at the City of Houston by September 30. A copy of the draft audit is attached as Exhibit "E."

Due to COVID-19, Mr. Applewhite requested that the Board appoint an individual to sign the letter of representation. The Board concurred to authorize President Reyes to sign the representation letter and coordinate with Mr. DeLeon for return to auditor.

DISCUSS EXISTING COMMITTEES, ESTABLISH NEW COMMITTEE(S) AND APPOINT MEMBERS TO EXISTING AND NEW COMMITTEES

Mr. DeLeon reported that the Chairperson, Vice Chair and Secretary serve on the Executive Committee, which will now consist of Directors Reyes, Bustamante and Cavazos. He next reported that members are needed for the Parks Committee and Infrastructure Committees consisting of three members each to avoid a quorum under the Open Meetings Act. Mr. DeLeon reported on existing projects and additional opportunities for parks and infrastructure. Following discussion, the Board concurred to appoint Directors Ortiz, Bustamante and Large to the Infrastructure Committee and appoint Directors Quiles, Cavazos and Ortiz to the Parks Committee.

GAUGE REPORT ON CAPITAL IMPROVEMENT PLANT DEVELOPMENT PROJECT

Director Reyes recognized Mr. Ali, who updated the Board on projects related to drain and mobility assessments to develop a Capital Improvement Project ("CIP") for approval by the City of Houston creation of projects that benefit the TIRZ. He also reported on bike and pedestrian facilities. Discussion ensued regarding safety, lane size, and traffic issues during events at the event centers. Moving forward, ideas and projects will be shared with the Infrastructure Committee.

PRESENTATIONS, REPORTS, OR UPDATES FROM DIRECTORS, CONSULTANTS, CITY OF HOUSTON STAFF, REGARDING DEVELOPMENT IN THE AUTHORITY AND ZONE AND IMPLEMENTATION OF PROJECT PLAN AND REINVESTMENT ZONE FINANCING PLAN

There were no presentations, reports or updates.

<u>CONVENE IN EXECUTIVE SESSION PURSUANT TO SECTIONS 551.087, CHAPTER 551,</u> <u>TEXAS GOVERNMENT CODE</u>

The Board did not convene in Executive Session.

[THE REMAINDER OF THIS PAGE IS INTENTIONALLY LEFT BLANK]

There being no further business to come before the Board, the meeting was adjourned.

Secretary

TAB

FOUR



Hardy Near Northside Redevelopment Authority Monthly Financial Report Summary January Board Meeting Monday, January 25, 2021

At the beginning of September, the Hardy Near Northside Redevelopment Authority (TIRZ #21) beginning Operating Fund Balance was \$763,257. TIRZ #21 received a total of \$302, mainly from banking interest. During the period, TIRZ #21 processed \$41,990 in disbursements during the period. 61% of the disbursements related to disbursements to Bracewell LLP for legal services (\$16,736) and to McCall Gibson Swedlund for the 2020 fiscal year audit (\$9,000). The ending balance as of month end December 31, 2020 was \$721,568.

The invoices pending approval total \$64,531. See attached "Unpaid Bills Detail" Report on page 3. A transfer of \$40,000 is required from the Pool Account to the Operating account to cover outstanding invoices.

Hardy Near Northside Redevelopment Authority **General Operating Fund** As of December 31, 2020

General Operating Fund

BEGINNING BALANCE			\$ 763,256.70
REVENUE			
BBVA Compass	9.27	Monthly Interest	
BBVA Compass	2.93	Monthly Interest	
BBVA Compass	2.21	Monthly Interest	
BBVA Compass	2.14	Monthly Interest	
TexPool Investment	83.70	Monthly Interest	
TexPool Investment	78.35	Monthly Interest	
TexPool Investment	69.95	Monthly Interest	
TexPool Investment	53.32	Monthly Interest	
Total Revenue			301.87

DISBURSEMENTS

301	1.8	7

,990.30

December 31, 2020

EFT	BBVA Compass	15.00	Bank Service Charge	
1083	Bracewell LLP	7,378.75	Legal Services	
1084	McCall Gibson Swedlund	7,000.00	2020 Audit Interim	
1086	TIFWorks LLC	5,662.50	Admin Consultants	
1085	The Morton Accounting Services	1,814.22	CPA Services	
1088	Bracewell LLP	9,357.14	Legal Services	
1089	McCall Gibson Swedlund	2,000.00	2020 Audit Final	
EFT	BBVA Compass	14.40	Bank Service Charge	
1091	TIFWorks LLC	4,278.50	Bike Share Agreement	
EFT	BBVA Compass	14.20	Bank Service Charge	
1090	The Morton Accounting Services	4,441.59	CPA Services	
EFT	BBVA Compass	14.00	Bank Service Charge	
Total Disburg	sements			41,
i otal Diobali				,

ENDING BALANCE	\$ 721,568.27
	 -

	Balance
LOCATION OF ASSETS	
BBVA Compass	\$ 30,226.77
TexPool Investment	 691,341.50
Total Account Balance	\$ 721,568.27

12:08 AM

01/20/21

HARDY/NEAR NORTHSIDE TIRZ # 21 Unpaid Bills Detail

As of January 20, 2021

Туре	Date	Num	Memo	Open Balance
Bracev	vell LLP			
Bill	11/30/2020	21896293	General Legal through November 30, 2020	300.00
Bill	11/30/2020	2189684	Meeting services through November 30, 2020	166.50
Bill	12/31/2020	21898808	General Legal through December 31, 2020	315.25
Total B	racewell LLP			781.75
Gauge	Engineering	LLC		
Bill	12/14/2020	1334	On Call Engineering Services through 12.4.20	1,275.00
Bill	12/14/2020	1335	Capital Improvement Plan Development through 12.4.20	44,929.50
Bill	12/14/2020	1336	Main Street Ped/Bike Improvements through 12.4.20	13,750.00
Total G	auge Enginee	ring LLC		59,954.50
Texas	Municipal Lea	igue Intergove	rnmental	
Bill	12/01/2020	6754-20/21	General Liabity Insurance FY20-21	930.34
Total To	exas Municipa	League Intergo	overnmental	930.34
The Mo	orton Account	tina Services		
Bill	12/31/2020		CPA Services and Invest. Officer Nov and Dec 2020	1,814.22
Total T	he Morton Acc	ounting Service	S	1,814.22
TIFWo	rks, LLC			
Bill	01/15/2021	18	General Consulting Services December 2 through January 15, 2021	1,050.00
Total T	FWorks, LLC			1,050.00
TOTAL				64,530.81

11:47 AM

01/20/21 Accrual Basis

HARDY/NEAR NORTHSIDE TIRZ # 21 Capital Projects Detail

September through December 2020

Туре	Date	Num	Adj	Name	Memo	Amount
Capital Impro T-2104 260 Bill	ovement Plan 00-3500 Block Mai 12/14/2020	in St 1336	(Gauge Engineering LLC	Main Street Ped/Bike Improvements through 12.4.20	13,750.00
Total T-210	04 2600-3500 Bloc	k Main St				13,750.00
Total Capital I	mprovement Plan					13,750.00
TOTAL						13,750.00

10:45 AM

01/20/21

Accrual Basis

HARDY/NEAR NORTHSIDE TIRZ # 21 Profit & Loss Budget vs. Actual

July through December 2020

	Jul - Dec 20	Budget	\$ Over Budget	% of Budget	
Ordinary Income/Expense					
Income Interest Income checking	38.34	1.620.00	-1,581.66		2.49
Interest on TexPool	511.27	1,020.00	-1,381.00 341.27	30	2.4
Tax increments	0.00	485,304.00	-485,304.00		0.0%
Total Income	549.61	487,094.00	-486,544.39		0.19
Cost of Goods Sold					
Capital Improvement Plan T-2103 English Street Park	0.00	122,000.00	-122,000.00	0.0%	
T-2103 English Street Park T-2104 2600-3500 Block Main St	13,750.00	55,000.00	-41,250.00	25.0%	
T-2199 Concrete Panel Replaceme	0.00	25,000.00	-25,000.00	0.0%	
Total Capital Improvement Plan	13,750.00	202,000.00	-188,250.00		6.8
Total COGS	13,750.00	202,000.00	-188,250.00		6.89
Gross Profit	-13,200.39	285,094.00	-298,294.39		-4.69
Expense					
Developer Reimbursement					
Hardy Yards/Cypress - Offsite	0.00	321,879.00	-321,879.00	0.0%	
Hardy Yards/Cypress - Onsite	0.00	125,175.00	-125,175.00	0.0%	
Developer Reimbursement - Other	442,893.60	0.00	442,893.60	100.0%	
Total Developer Reimbursement	442,893.60	447,054.00	-4,160.40	ę	99.19
Other Types of Expenses Other Costs	8,818.00				
Total Other Types of Expenses	8,818.00				
Program and Project Consultants					
Planning Consultants	9,941.00	17,825.00	-7,884.00	55.8%	
Engineering Consultation	46,204.50	225,000.00	-178,795.50	20.5%	
Legal Consultants	4,243.64	20,000.00	-15,756.36	21.2%	
Total Program and Project Consultants	60,389.14	262,825.00	-202,435.86	2	23.09
TIRZ Administration Overhead					
Tax Consultants	1,868.40	2,000.00	-131.60	93.4%	
Accounting Services	8,070.03	10,000.00	-1,929.97	80.7%	
Administrative Services	13,274.00	35,000.00	-21,726.00	37.9%	
Audit Services	9,000.00	10,000.00	-1,000.00	90.0%	
Bank Charges	87.20 930.34	0.00	87.20 -69.66	100.0%	
Insurance - Liability Office Expense	930.34	1,000.00 250.00	-09.00	93.0% 0.0%	
Total TIRZ Administration Overhead	33,229.97	58.250.00	-25,020.03		57.0°
Total Expense	545,330.71	768,129.00	-222,798.29		71.09
Net Ordinary Income	-558,531.10	-483,035.00	-75,496.10		15.69
t Income	-558,531.10	-483,035.00	-75,496.10		15.6%
	-000,001.10	-403,033.00	-75,490.10	1	13.07

10:55 AM

01/20/21

Accrual Basis

HARDY/NEAR NORTHSIDE TIRZ # 21 Balance Sheet Prev Year Comparison As of December 31, 2020

	Dec 31, 20	Dec 31, 19	\$ Change	% Change
ASSETS Current Assets				
Checking/Savings BBVA Compass Tex Pool AC 7932300001	30,226.77 691,341.50	96,416.72 687,902.97	-66,189.95 3,438.53	-68.7% 0.5%
Total Checking/Savings	721,568.27	784,319.69	-62,751.42	-8.0%
Total Current Assets	721,568.27	784,319.69	-62,751.42	-8.0%
TOTAL ASSETS	721,568.27	784,319.69	-62,751.42	-8.0%
LIABILITIES & EQUITY Liabilities Current Liabilities Accounts Payable *Accounts Payable	63,480.81	68,556.29	-5,075.48	-7.4%
Total Accounts Payable	63,480.81	68,556.29	-5,075.48	-7.4%
Total Current Liabilities	63,480.81	68,556.29	-5,075.48	-7.4%
Total Liabilities	63,480.81	68,556.29	-5,075.48	-7.4%
Equity *Fund Balance Net Income	1,216,618.56 -558,531.10	1,229,429.33 -513,665.93	-12,810.77 -44,865.17	-1.0% -8.7%
Total Equity	658,087.46	715,763.40	-57,675.94	-8.1%
TOTAL LIABILITIES & EQUITY	721,568.27	784,319.69	-62,751.42	-8.0%

12:10 AM

01/20/21

Accrual Basis

HARDY/NEAR NORTHSIDE TIRZ # 21

Profit & Loss Detail

July through December 2020

Туре	Date	Num	Adj	Name	Memo	Amount
	ome/Expense					
Income						
	est Income che	ескіпд			Internet	3.64
Deposit Deposit	07/01/2020 08/01/2020				Interest Interest	18.15
Deposit	09/01/2020					9.27
Deposit	10/01/2020				Interest Interest	2.93
Deposit	11/01/2020				Interest	2.33
Deposit	12/01/2020				Interest	2.14
Total	Interest Income	checking				38.34
Inter	est on TexPool					
Deposit	07/31/2020				Interest	122.19
Deposit	08/31/2020				Interest	103.76
Deposit	09/30/2020				Interest	83.70
Deposit	10/31/2020				Interest	78.35
Deposit	11/30/2020				Interest	69.95
Deposit	12/31/2020				Interest	53.32
Tota	Interest on Tex	Pool				511.27
	increments					
Gener	07/01/2020	CPA	*	City of Houston, TX	Receivable of Tax Increment due from City	-478,500.60
Deposit	07/08/2020			City of Houston, TX	Deposit	478,500.60
Tota	Tax increments	;				0.00
Total In	come					549.61
	Goods Sold					
	tal Improvemer					
I- Bill	2104 2600-3500 12/14/2020	1336	in St	Gauge Engineering LLC	Main Street Ped/Bike Improvements through 12.4.20	13,750.00
	otal T-2104 2600		k Main			13,750.00
	Capital Improve		K Main			13,750.00
Total C						13,750.00
Gross Pro						-13,200.39
Expens						-10,200.03
	eloper Reimbur	sement				
Bill	07/22/2020	Devel		CRV Hardy Yards, L. P.	Reimbursement to CRV Hardy Yards	442,893.60
					Reinbulschien to on v hardy raids	
Tota	I Developer Rein	nbursement	t			442,893.60
	er Types of Expe ther Costs	enses				
Bill	07/22/2020	02071		Houston Bike Share	Hardy Yards	8,818.00
Тс	otal Other Costs					8,818.00
Tota	Other Types of	Expenses				8,818.00
	ram and Projec		ints			
	anning Consult					
Bill	09/21/2020	16		TIFWorks, LLC	General Consulting Services January through September 20, 2	5,662.50
Bill	12/02/2020	17		TIFWorks, LLC	General Consulting Services September 20 through December	4,278.50
Тс	otal Planning Co	nsultants				9,941.00
г.	ainooring Car	cultation				
	ngineering Con				On Call Engineering Services through 40.4.20	4 075 00
Bill	12/14/2020 12/14/2020	1334		Gauge Engineering LLC	On Call Engineering Services through 12.4.20	1,275.00
Bill	12/14/2020	1335		Gauge Engineering LLC	Capital Improvement Plan Development through 12.4.20	44,929.50
Тс	otal Engineering	Consultatio	n			46,204.50
						,

12:10 AM

01/20/21

Accrual Basis

HARDY/NEAR NORTHSIDE TIRZ # 21

Profit & Loss Detail

July through December 2020

_	Date	Num	Adj	Name	Memo	Amount
L	egal Consultants					
Bill Bill	General Counse 07/31/2020 09/30/2020	el Represe 21888 21893	ntation	l Bracewell LLP Bracewell LLP	General Counsel services through July 31, 2020 General Counsel services through September 30, 2020	2,000.00 1,200.00
Bill	10/31/2020	21893		Bracewell LLP	General Counsel services through October 31, 2020	428.39
Bill	11/30/2020	21896		Bracewell LLP	General Legal through November 30, 2020	300.00
Bill	12/31/2020	21898		Bracewell LLP	General Legal through December 31, 2020	315.25
	Total General Co	ounsel Repi	resenta	tion		4,243.64
Т	otal Legal Consult	tants				4,243.64
Tota	al Program and Pro	oject Consu	ultants			60,389.14
	Z Administration ax Consultants	Overhead	I			
Bill	07/01/2020	55573		Equi-Tax Inc.	July - June 2021 Consultant Services fee per Contract	1,868.40
т	otal Tax Consulta	nts				1,868.40
A	Accounting Servio	ces				
Bill	08/31/2020	2100		The Morton Accounting Services	CPA Services and Invest. Officer July and Aug 2020	1,814.22
Bill Bill	10/31/2020 12/31/2020	2120 2158		The Morton Accounting Services The Morton Accounting Services	CPA Services and Invest. Officer Sept and Oct 2020 CPA Services and Invest. Officer Nov and Dec 2020	4,441.59 1,814.22
	otal Accounting S			The Merten Accounting Corvices		8,070.03
	Administrative Se					0,010.00
Bill	07/31/2020	21888		Bracewell LLP	Meeting services through July 31, 2020	4,906.25
Bill	08/31/2020	21889		Bracewell LLP	Meeting services through August 31, 2020	472.50
Bill	09/30/2020	21893		Bracewell LLP	Meeting services through September 30, 2020	6,048.00
Bill Bill	10/31/2020 11/30/2020	21893 21896		Bracewell LLP Bracewell LLP	Meeting services through October 31, 2020 Meeting services through November 30, 2020	1,680.75 166.50
т	otal Administrative	e Services				13,274.00
F	udit Services					
Bill	09/17/2020	2020		McCall Gibson Swedlund Barfo		7,000.00
Bill	10/31/2020	2020		McCall Gibson Swedlund Barfo	FYE 06.30.20 Audit - Final billing	2,000.00
Т	otal Audit Service	S				9,000.00
	Bank Charges					44.00
Check Check	07/15/2020 08/15/2020				Service Charge Service Charge	14.60 15.00
Check	09/15/2020				Service Charge	15.00
Check	10/15/2020				Service Charge	14.40
Check	11/15/2020				Service Charge	14.20
Check	12/15/2020				Service Charge	14.00
Т	otal Bank Charge	S				87.20
lı Bill	nsurance - Liabili 12/01/2020	i ty 6754		Texas Municipal League Interg	2020-2021 FY Insurance	930.34
т	otal Insurance - Li	iability				930.34
Tota	al TIRZ Administra	ition Overh	ead			33,229.97
	Expense					545,330.71
Total E						
	y Income					-558,531.10

Hardy/Near Northside Redevelopment Authority Melissa Morton, Bookkeeper 1125 Cypress Station Drive Building H-4 Houston, TX 77090

January 06, 2021 Invoice Number 21898808 BA: 04674 Clark Stockton Lord

Our Matter #: 0037619.000001 For Services Through December 31, 2020 General Counsel

<u>Date</u>	Description	<u>Timekeeper</u>	<u>Hours</u>	<u>Rate</u>	<u>Amount</u>
12/01/20	Review audit letter.	Mary D. Bishop	0.25	675.00	168.75
12/01/20	Review client matters and billing, and prepare audit letter to McCall Gibson	Scott E. Legg	0.50	293.00	146.50
Total Fees	5				\$ 315.25

Summary of Fees

Timekeeper	<u>Title</u>	<u>Hours</u>	<u>Rate</u>	<u>Amount</u>
Mary D. Bishop	Counsel	0.25	675.00	168.75
Scott E. Legg	Paralegal	0.50	293.00	146.50
Total Summary of Fees		0.75		\$ 315.25

Total Fees, Expenses and Charges

\$ 315.25

Bracewell LLP 711 Louisiana Street, Suite 2300 Houston, Texas 77002 bracewell.com

AUSTIN CONNECTICUT DALLAS DUBAI HOUSTON LONDON NEW YORK SAN ANTONIO SEATTLE WASHINGTON, DC

REMITTANCE PAGE

Client: Hardy/Near Northside Redevelopment Authority Matter: General Counsel	January 06, 2021 Invoice Number. 21898808
Matter No: 0037619.000001	
Total Fees	\$ 315.25
Total Expenses	\$ 0.00
Total Fees, Expenses and Charges	\$ 315.25
Total Current Billing for this Matter	\$ 315.25
Balance Forward	\$ 300.00
Please Remit Total Balance Due	\$ 615.25

PLEASE RETURN THIS REMITTANCE PAGE WITH YOUR PAYMENT

Wire Transfer Information

Wire to: Wells Fargo Bank, N.A. 420 Montgomery San Francisco, CA 94104

Name on Account: Bracewell LLP Bank Account No: 5436952757 ABA Number **(For Wire Transfers Only)** : 121000248; **(For ACH'S Only)**: 111900659 For International Wires Also Include Swift Code (for both US and Foreign Funds): **WFBIUS6S** Please include the invoice number as a reference when sending the wire. **21898808**

Check Information	Courier Information
Bracewell LLP	Wells Fargo Lockbox Services
P.O. Box 207486	P.O. Box 207486
Dallas, TX 75320-7486	2975 Regent Blvd
Tax ID 74-1024827	Irving, TX 75063

Credit Card Information: https://www.e-billexpress.com/ebpp/Bracewell/

Bracewell LLP 711 Louisiana Street, Suite 2300 Houston, Texas 77002 bracewell.com

LONDON NEW YORK

SEATTLE

Hardy/Near Northside Redevelopment Authority Melissa Morton, Bookkeeper 1125 Cypress Station Drive Building H-4 Houston, TX 77090

December 03, 2020 Invoice Number 21896293 BA: 04674 Clark Stockton Lord

Our Matter #:	0037619.000001 For Services Through November 30, 2020
	General Counsel

<u>Date</u>	Description	<u>Timekeeper</u>	<u>Hours</u>	<u>Rate</u>	<u>Amount</u>
11/05/20	Telephone conference R Del Leon and Metro regarding Fulton property issues.	Clark Stockton Lord	0.75	400.00	300.00
Total Fees	5				\$ 300.00

Summary of Fees

<u>Timekeeper</u>	<u>Title</u>	Hours	<u>Rate</u>	<u>Amount</u>
Clark Stockton Lord	Partner	0.75	400.00	300.00
Total Summary of Fees		0.75		\$ 300.00

Total Fees, Expenses and Charges

\$ 300.00

Bracewell LLP 711 Louisiana Street, Suite 2300 Houston, Texas 77002 bracewell.com

AUSTIN CONNECTICUT DALLAS DUBAI HOUSTON LONDON NEW YORK SAN ANTONIO SEATTLE WASHINGTON, DC

REMITTANCE PAGE

Client: Hardy/Near Northside Redevelopment Authority Matter: General Counsel	December 03, 2020 Invoice Number. 21896293
Matter No: 0037619.000001	
Total Fees	\$ 300.00
Total Expenses	\$ 0.00
Total Fees, Expenses and Charges	\$ 300.00
Total Current Billing for this Matter	\$ 300.00
Balance Forward	\$ 1,628.39
Please Remit Total Balance Due	\$ 1,928.39

PLEASE RETURN THIS REMITTANCE PAGE WITH YOUR PAYMENT

Wire Transfer Information

Wire to: Wells Fargo Bank, N.A. 420 Montgomery San Francisco, CA 94104

Name on Account: Bracewell LLP Bank Account No: 5436952757 ABA Number **(For Wire Transfers Only)** : 121000248; **(For ACH'S Only)**: 111900659 For International Wires Also Include Swift Code (for both US and Foreign Funds): **WFBIUS6S** Please include the invoice number as a reference when sending the wire. **21896293**

Courier Information
Wells Fargo Lockbox Services
P.O. Box 207486
2975 Regent Blvd
Irving, TX 75063

Credit Card Information:

https://www.e-billexpress.com/ebpp/Bracewell/

Bracewell LLP 711 Louisiana Street, Suite 2300 Houston, Texas 77002 bracewell.com

DUBAI

LONDON NEW YORK

SEATTLE

Hardy/Near Northside Redevelopment Authority Melissa Morton, Bookkeeper 1125 Cypress Station Drive Building H-4 Houston, TX 77090

December 03, 2020 Invoice Number 21896284 BA: 04674 Clark Stockton Lord

Our Matter #: 0037619.000003 For Services Through November 30, 2020 Meeting Services

<u>Date</u>	Description	<u>Timekeeper</u>	<u>Hours</u>	<u>Rate</u>	<u>Amount</u>
11/06/20	Receive and review District correspondence.	Brenda Presser	0.25	333.00	83.25
11/10/20	Receive and respond to District correspondence.	Brenda Presser	0.25	333.00	83.25
Total Fees	5				\$ 166.50

Summary of Fees

Timekeeper	<u>Title</u>	<u>Hours</u>	<u>Rate</u>	<u>Amount</u>
Brenda Presser	Paralegal	0.50	333.00	166.50
Total Summary of Fees		0.50		\$ 166.50

Total Fees, Expenses and Charges

\$ 166.50

Bracewell LLP 711 Louisiana Street, Suite 2300 Houston, Texas 77002 bracewell.com

AUSTIN CONNECTICUT DALLAS DUBAI HOUSTON LONDON NEW YORK SAN ANTONIO SEATTLE WASHINGTON, DC

REMITTANCE PAGE

Client: Hardy/Near Northside Redevelopment Authority Matter: Meeting Services	December 03, 2020 Invoice Number. 21896284
Matter No: 0037619.000003	
Total Fees	\$ 166.50
Total Expenses	\$ 0.00
Total Fees, Expenses and Charges	\$ 166.50
Total Current Billing for this Matter	\$ 166.50
Balance Forward	\$ 7,728.75
Please Remit Total Balance Due	\$ 7,895.25

PLEASE RETURN THIS REMITTANCE PAGE WITH YOUR PAYMENT

Wire Transfer Information

Wire to: Wells Fargo Bank, N.A. 420 Montgomery San Francisco, CA 94104

Name on Account: Bracewell LLP Bank Account No: 5436952757 ABA Number **(For Wire Transfers Only)** : 121000248; **(For ACH'S Only)**: 111900659 For International Wires Also Include Swift Code (for both US and Foreign Funds): **WFBIUS6S** Please include the invoice number as a reference when sending the wire. **21896284**

Courier Information
Wells Fargo Lockbox Services
P.O. Box 207486
2975 Regent Blvd
Irving, TX 75063

Credit Card Information: https://www.e-billexpress.com/ebpp/Bracewell/

Bracewell LLP 711 Louisiana Street, Suite 2300 Houston, Texas 77002 bracewell.com

LONDON NEW YORK

PROGRESS REPORT

DECEMBER 2020

HARDY/NEAR NORTHSIDE REDEVELOPMENT AUTHORITY/TIRZ 21



TASK ORDER #1: ON-CALL CONTRACT

Activities This Period:

- Pinckney Trail
 - Plans Review
 - o Site Visit
- Developed METRO parcels within TIRZ 21 boundary exhibit

TASK ORDER #2: CAPITAL IMPROVEMENT PLAN DEVELOPMENT

Activities This Period:

- Mobility Analysis
 - o Developed Mobility Factbook that included
 - ADT and trips data within TIRZ 21
 - Commute Characteristics
 - Existing Mobility Network and Pavement Conditions
 - NHHIP Vision Plan
 - Transit Network
 - Bikeway Network
 - Safety Crash Data Vehicular, Ped and Bike
- Drainage Analysis
 - o Data Collection and Processing, Site Visits
 - Developed exhibits for impervious areas, open ditch roads, curb & gutter roads
 - Flooding structures Exhibit
 - o Building Storm sewer network from GIMS to start evaluating existing conditions
 - o Obtained LiDAR data for the area to understand topography
 - o Obtained reports of adjacent ongoing projects.

TASK ORDER #3: MAIN STREET PED/BIKE IMPROVEMENTS

Activities This Period:

- Conducted site visit
- Documented existing conditions with measurements and images
- Evaluated different cross sections for Ped/Bike Safety
- Began evaluating geometrics on aerial imagery
- Obtained plans and info ongoing City project



Gauge Engineering 3200 Wilcrest Dr. Suite 220 Houston, TX 77042

Hardy/Near Northside Redevelopment Authority/TIRZ 21	Invoice number	1334
c/o Bracewll, LP and Tifworks	Date	12/14/2020
711 Louisiana Street, Suite 2300		
Houston, TX 77002	Project 1081 TO #1	- TIRZ 21 On-Call Services

Professional Services Provided Through December 04, 2020

Invoice Summary								
Description			Contract Amount	Prior Billed	Total Billed	Remaining	Current Billed	
ON-CALL ENGINEE	N-CALL ENGINEERING SERVICES		10,000.00 0.00		10,000.00 0.00 1,275.00 8,725.00	0.00 1,275.00	8,725.00	1,275.00
		Total	10,000.00	0.00	1,275.00	8,725.00	1,275.00	
Aging Summary Invoice Number	Invoice Date	Outstanding	Current	Over 30	Over 60	Over 90	Over 120	
1334	12/14/2020	1,275.00	1,275.00					
	Total	1,275.00	1,275.00	0.00	0.00	0.00	0.00	

I certify the above to be true and correct

Muhammad Ali, PE

Please make checks payable to: Gauge Engineering, LLC 3200 Wilcrest Dr, Suite 220 Houston, TX 77042

Please send ACH/Wire payments to: Amegy Bank Routing No.: 113011258 Account No.: 5797315123



Hardy/Near Northside Redevelopment Authority/TIRZ 21 c/o Bracewll, LP and Tifworks 711 Louisiana Street, Suite 2300 Houston, TX 77002

Invoice	number	1335
Date		12/14/2020
Project	1082 TO #	2 - TIRZ 21 - CIP

Professional Services Provided Through December 04, 2020

Description		Contract Amount	Percent Complete	Prior Billed	Total Billed	Remaining	Current Billed
Drainage Analysis		121,555.00	30.00	0.00	36,466.50	85,088.50	36,466.50
Mobility Analysis		59,340.00	14.26	0.00	8,463.00	50,877.00	8,463.00
CIP Planning		44,230.00	0.00	0.00	0.00	44,230.00	0.00
Mgmt & QA/QC		23,320.00	0.00	0.00	0.00	23,320.00	0.00
Expenses		1,555.00	0.00	0.00	0.00	1,555.00	0.00
	Total	250,000.00	17.97	0.00	44,929.50	205,070.50	44,929.50

						Invoice total	44,929.50
Aging Summary	Inveites Data	Outoton dia a	Current	0.000	0	Over 00	Quer 120
Invoice Number	Invoice Date	Outstanding	Current	Over 30	Over 60	Over 90	Over 120
1335	12/14/2020	44,929.50	44,929.50				
	Total	44,929.50	44,929.50	0.00	0.00	0.00	0.00

I certify the above to be true and correct

Muhammad Ali, PE

Please make checks payable to: Gauge Engineering, LLC 3200 Wilcrest Dr, Suite 220 Houston, TX 77042

Please send ACH/Wire payments to: Amegy Bank Routing No.: 113011258 Account No.: 5797315123

Hardy/Near Northside Redevelopment Authority/TIRZ 21



Hardy/Near Northside Redevelopment Authority/TIRZ 21 c/o Bracewll, LP and Tifworks 711 Louisiana Street, Suite 2300 Houston, TX 77002 Invoice number Date 1336 12/14/2020

Invoice total

13,750.00

Project 1083 TO #3 - MAIN STREET TECH MEMO

Professional Services Provided Through December 04, 2020

Description		Contract Amount	Percent Complete	Prior Billed	Total Billed	Remaining	Current Billed
Preliminary Engineering		55,000.00	25.00	0.00	13,750.00	41,250.00	13,750.00
	Total	55,000.00	25.00	0.00	13,750.00	41,250.00	13,750.00

Aging Summary							
Invoice Number	Invoice Date	Outstanding	Current	Over 30	Over 60	Over 90	Over 120
1336	12/14/2020	13,750.00	13,750.00				
	Total	13,750.00	13,750.00	0.00	0.00	0.00	0.00

I certify the above to be true and correct

Muhammad Ali, PE

Please make checks payable to: Gauge Engineering, LLC 3200 Wilcrest Dr, Suite 220 Houston, TX 77042

Please send ACH/Wire payments to: Amegy Bank Routing No.: 113011258 Account No.: 5797315123



Invoice

Date	Invoice #
12/31/2020	2158

	Northside Redevelopment Auth na St Suite 2300 77002				
			[Terms	Due Date
			-	Net 30	1/30/2021
Serviced	Description		Hours	Rate	Amount
2/31/2020 2/31/2020	Accounting/CPA Services and Investment Officer - Novem December Postage		2	900.00	1,800.00
The M	ase Remit Payment to: lorton Accounting Service	Į	Total	I	\$1,814.22
	ypress Station Dr. Bldg H-4 Houston, TX 77090		Paymen	ts/Credits	\$0.00
or v	ia the Intuit payment link in the email.		Balance	e Due	\$1,814.22

INVOICE

TIFWorks, LLC P.O. Box 10330 Houston, Texas 77206 (832)-978-5910 rdeleon1028@sbcglobal.net Date: 1/15/2021 Invoice # Number 18

Ed Reyes Chairman of the Board Hardy/Near Northside Redevelopment Authority Tax Increment Investment Zone Number Twenty-One, City of Houston

Salesperson Job							
Ralph De Leon Hardy/Near Northside Redevelopment Authority General Consulting Services 12/2/2020thru 1/15/2021							
Qty		Description	Unit Price	Line Total			
Labor (Hours)		Meetings, Travel, Mileage, Electronic Correspondence and Telephone Calls:					
1.25	prim	tronic and telephonic correspondence December 2, 2020 thru January 15, 2021, narily with Gauge Engineering related to Infrastructure Study, METRO related to pus Tracks on Main Street, and various Board Members.	\$150.00	\$187.50			
5	Fult	L1/2020 – Zone Reconnaissance along Quitman, the intersection of Quitman and on with Jorge, followed by CIP/Infrastructure Committee meeting with Daniel, e, and Muhammed @ Daniel's Office, including mileage and travel.	\$150.00	\$750.00			
1		2/2021 – Conference Call with Chris Yuko and Daniel related to new multifamily elopment at Main St. and Boundary St. by Marquette Companies.	\$150.00	\$150.00			
	Total						

То

orur

Make all checks payable to TIFWorks, LLC

Thank you for your business!

BILLING STATEMENT Questions? Please contact Carol Platt at cplatt@tmlirp.org or extension 2415

Texas Municipal League Intergovernmental Risk Pool 1821 Rutherford Lane, First Floor Austin, Texas 78754 (512) 491-2300 • (800) 537-6655

Hardy/Near Northside RDA/TIRZ #21 Attn: Ralph De Leon P.O. Box 10330 Houston, Texas 77206 Statement Date Due Date Contract Number 12/01/2020 DUE UPON RECEIPT 6754

New Charg	ges Detail		Account R	ecap
12/01/2020 12/01/2020 12/01/2020 Subtotal - Co	Errors & Omissions Liability General Liability Automobile Liability ontribution Installment	\$648.00 \$269.00 \$66.00 \$983.00	Balance from Previous Statement:	(\$33.00)
Subtotal - Co	ontribution Changes	\$0.00	Total Payments Received:	\$0.00
12/01/2020	Pre-Payment Discount - Errors and Omissions Liability	(\$12.96)		
	Pre-Payment Discount - Automobile Liability Pre-Payment Discount - General Liability her Charges / (Credits)	(\$1.32) (\$5.38) (\$19.66)	Total New Charges / (Credits):	\$963.34
Grand Total	- New Charges / (Credits)	\$963.34	Balance:	\$930.34

RETURN THIS PORTION WITH YOUR PAYMENT

067540000093034000000000000000000000000093034

Hardy/Near Northside RDA/TIRZ #21 Ralph De Leon P.O. Box 10330 Houston, Texas77206

TML Intergovernmental Risk Pool PO Box 388 San Antonio, TX 78292-0388

SINGLE SHEET OF PLAIN COLORED PAPER

HARDY/NEAR NORTHSIDE TIRZ # 21 Unpaid Bills Detail As of December 2, 2020

Туре	Date	Num	Memo	Open Balance
Bracev	vell LLP			
Bill	09/30/2020	21893021	Meeting services through September 30, 2020	6,048.00
Bill Bill	09/30/2020 10/31/2020	21893046 21893986	General Counsel services through September 30, 2020 Meeting services through October 31, 2020	1,200.00 1,680.75
Bill	10/31/2020	21893992	General Counsel services through October 31, 2020	428.39
Total B	racewell LLP			9,357.14
McCal	Gibson Swedl	und Barfoot PL	LC	
Bill	10/31/2020	2020 Aud	FYE 06.30.20 Audit - Final billing	2,000.00
Total M	lcCall Gibson Sv	wedlund Barfoot	PLLC	2,000.00
The Me	orton Accounti	ng Services		
Bill	10/31/2020	2120	CPA Services and Invest. Officer Sept and Oct 2020	4,441.59
Total T	he Morton Acco	unting Services		4,441.59
TIFWo	rks, LLC			
Bill	12/02/2020	17	General Consulting Services September 20 through Decembe	4,278.50
Total T	IFWorks, LLC			4,278.50
TOTAL				20,077.23

Hardy/Near Northside Redevelopment Authority Melissa Morton, Bookkeeper 1125 Cypress Station Drive Building H-4 Houston, TX 77090

October 06, 2020 Invoice Number 21893021 BA: 04674 Clark Stockton Lord

Our Matter #: 0037619.000003 For Services Through September 30, 2020 Meeting Services

<u>Date</u>	Description	Timekeeper	<u>Hours</u>	<u>Rate</u>	<u>Amount</u>
09/02/20	Coordinate with Administrator to confirm meeting date for September. Revise agenda and update meeting matters.	Brenda Presser	2.00	315.00	630.00
09/03/20	Draft minutes of July meeting. Draft agenda for September meeting.	Brenda Presser	4.00	315.00	1,260.00
09/04/20	Draft minutes. Revise agenda. Update District Directory and Agenda Calendar. Prepare Disclosure Statements and transmit to bookkeeper. Draft resolution for annual review of investment policy. Coordinate with administrator for review and follow up on meeting materials.		5.00	315.00	1,575.00
09/08/20	Receive and respond to District correspondence.	Brenda Presser	0.50	315.00	157.50
09/11/20	Revise agenda.	Brenda Presser	0.50	315.00	157.50
09/21/20	Revise agenda. Follow up with working group for review and approval of agenda and board packet items.	Brenda Presser	0.50	315.00	157.50
09/24/20	Coordinate with team for posting and distribution of agenda and minutes. Review sharefile link.	Brenda Presser	1.50	315.00	472.50
09/25/20	Prepare for posting and distribution of documents.	Brenda Presser	1.50	315.00	472.50
09/28/20	Prepare for and attend regular meeting.	Brenda Presser	3.50	315.00	1,102.50

Bracewell LLP 711 Louisiana Street, Suite 2300 Houston, Texas 77002 bracewell.com

AUSTIN CONNECTICUT DALLAS DUBAI HOUSTON LONDON NEW YORK SAN ANTONIO SEATTLE WASHINGTON, DC

Page 2

Client: Hardy/Near Northside Redevelopment Authority

October 06, 2020 Invoice Number: 21893021

Date	Description	<u>Timekeeper</u>	<u>Hours</u>	<u>Rate</u>	<u>Amount</u>
09/29/20	Post meeting follow up, including preparation of previous minutes for signature. Update District's official records. Receive and respond to District correspondence.	Brenda Presser	4.00	315.00	1,260.00
09/30/20	Prepare copies of Resolution Regarding Annual Review of Investment Policy and transmittal package to Mr. DeLeon to obtain signature by Secretary.	Brenda Presser	1.00	315.00	315.00
Total Fees	5				\$ 7,560.00
Discount				\$	(1,512.00)
Total Adju	usted Fees				\$ 6,048.00

Summary of Fees

<u>Timekeeper</u>	<u>Title</u>	<u>Hours</u>	<u>Rate</u>	<u>Amount</u>
Brenda Presser Total Summary of Fees	Paralegal	<u>24.00</u> 24.00	315.00 _	7,560.00 \$ 7,560.00

Total Fees, Expenses and Charges

\$ 6,048.00

Bracewell LLP 711 Louisiana Street, Suite 2300 Houston, Texas 77002 bracewell.com

DUBAI

HOUSTON

LONDON NEW YORK

SAN ANTONIO

REMITTANCE PAGE

Client: Hardy/Near Northside Redevelopment Authority Matter: Meeting Services	October 06, 2020 Invoice Number. 21893021
Matter No: 0037619.000003	
Total Fees	\$ 7,560.00
Total Adjustments	\$ (1,512.00)
Total Adjusted Fees	\$ 6,048.00
Total Expenses	\$ 0.00
Total Fees, Expenses and Charges	\$ 6,048.00
Total Current Billing for this Matter	\$ 6,048.00
Balance Forward	\$ 0.00
Please Remit Total Balance Due	\$ 6,048.00
PLEASE RETURN THIS REMITTANCE PAGE WITH YOUR PAYN	1ENT

EASE RETURN THIS REIVITTANCE PAGE WITH YOUR PAYIVIENT

Wire Transfer Information

Wells Fargo Bank, N.A. 420 Montgomery San Francisco, CA 94104 Wire to:

Name on Account: Bracewell LLP Bank Account No: 5436952757 ABA Number (For Wire Transfers Only): 121000248; (For ACH'S Only): 111900659 For International Wires Also Include Swift Code (for both US and Foreign Funds): WFBIUS6S Please include the invoice number as a reference when sending the wire. 21893021

Check Information	Courier Information
Bracewell LLP	Wells Fargo Lockbox Services
P.O. Box 207486	P.O. Box 207486
Dallas, TX 75320-7486	2975 Regent Blvd
Tax ID 74-1024827	Irving, TX 75063

Credit Card Information: https://www.e-billexpress.com/ebpp/Bracewell/

Bracewell LLP 711 Louisiana Street, Suite 2300 Houston, Texas 77002 bracewell.com

Hardy/Near Northside Redevelopment Authority Melissa Morton, Bookkeeper 1125 Cypress Station Drive Building H-4 Houston, TX 77090

October 06, 2020 Invoice Number 21893046 BA: 04674 Clark Stockton Lord

Our Matter #: 0037619.000001 For Services Through September 30, 2020 General Counsel

<u>Date</u>	Description	<u>Timekeeper</u>	<u>Hours</u>	<u>Rate</u>	<u>Amount</u>
09/11/20	Prepare agenda; prepare for meeting; teleconference with R DeLeon.	Clark Stockton Lord	1.00	400.00	400.00
09/28/20	Prepare for and attend board meeting,	Clark Stockton Lord	2.00	400.00	800.00
Total Fees	5				\$ 1,200.00

Summary of Fees

Timekeeper	<u>Title</u>	<u>Hours</u>	<u>Rate</u>	<u>Amount</u>
Clark Stockton Lord	Partner	3.00	400.00	1,200.00
Total Summary of Fees		3.00	_	\$ 1,200.00

Total Fees, Expenses and Charges

\$ 1,200.00

Bracewell LLP 711 Louisiana Street, Suite 2300 Houston, Texas 77002 bracewell.com

AUSTIN CONNECTICUT DALLAS DUBAI HOUSTON LONDON NEW YORK SAN ANTONIO SEATTLE WASHINGTON, DC

REMITTANCE PAGE

Client: Hardy/Near Northside Redevelopment Authority Matter: General Counsel	October 06, 2020 Invoice Number. 21893046
Matter No: 0037619.000001	
Total Fees	\$ 1,200.00
Total Expenses	\$ 0.00
Total Fees, Expenses and Charges	\$ 1,200.00
Total Current Billing for this Matter	\$ 1,200.00
Balance Forward	\$ 0.00
Please Remit Total Balance Due	\$ 1,200.00

PLEASE RETURN THIS REMITTANCE PAGE WITH YOUR PAYMENT

Wire Transfer Information

Wire to: Wells Fargo Bank, N.A. 420 Montgomery San Francisco, CA 94104

Name on Account: Bracewell LLP Bank Account No: 5436952757 ABA Number **(For Wire Transfers Only)** : 121000248; **(For ACH'S Only)**: 111900659 For International Wires Also Include Swift Code (for both US and Foreign Funds): **WFBIUS6S** Please include the invoice number as a reference when sending the wire. **21893046**

Courier Information
Wells Fargo Lockbox Services
P.O. Box 207486
2975 Regent Blvd
Irving, TX 75063

Credit Card Information: https://

https://www.e-billexpress.com/ebpp/Bracewell/

Bracewell LLP 711 Louisiana Street, Suite 2300 Houston, Texas 77002 bracewell.com

DUBAI

LONDON NEW YORK

SEATTLE

Hardy/Near Northside Redevelopment Authority Melissa Morton, Bookkeeper 1125 Cypress Station Drive Building H-4 Houston, TX 77090

November 03, 2020 Invoice Number 21893986 BA: 04674 Clark Stockton Lord

Our Matter #: 0037619.000003 For Services Through October 31, 2020 Meeting Services

<u>Date</u>	Description	Timekeeper	<u>Hours</u>	<u>Rate</u>	<u>Amount</u>
10/02/20	Respond to auditor request for documents. Update Authority's official records.	Brenda Presser	1.00	315.00	315.00
10/08/20	Receive and review correspondence. Update the Authority's official records.	Brenda Presser	0.50	315.00	157.50
10/13/20	Assist attorney with a search for a particular agreement relating to a particular bike path.	Brenda Presser	1.00	315.00	315.00
10/16/20	Update exhibits to minutes.	Brenda Presser	0.50	315.00	157.50
10/21/20	Receive and review correspondence.	Brenda Presser	0.50	315.00	157.50
10/22/20	Receive and review correspondence.	Brenda Presser	0.50	315.00	157.50
10/23/20	Follow up with Ralph Deleon on outstanding correspondence.	Brenda Presser	0.50	315.00	157.50
10/27/20	Receive and respond to District correspondence.	Brenda Presser	0.25	315.00	78.75
10/29/20	Receive and review District correspondence.	Brenda Presser	0.50	315.00	157.50
Total Fees	5				\$ 1,653.75

Bracewell LLP 711 Louisiana Street, Suite 2300 Houston, Texas 77002 bracewell.com

AUSTIN CONNECTICUT DALLAS DUBAI HOUSTON LONDON NEW YORK SAN ANTONIO SEATTLE WASHINGTON, DC

Client: Hardy/Near Northside Redevelopment Authority

November 03, 2020 Invoice Number: 21893986

Summary of Fees

Brenda Presser	Paralegal	5.25	315.00	1,653.75
otal Summary of Fees		5.25		\$ 1,653.75
	Expense			

<u>Date</u>	<u>Cost</u>	Description	<u>Amount</u>
09/25/20	Delivery Services/Messenger	3rd Party Courier 2020-09-25 Clark Stockton Lord #408188	27.00
Total Exp	enses	_	\$ 27.00
Total Fee	s, Expenses and Charges		\$ 1,680.75

Bracewell LLP 711 Louisiana Street, Suite 2300 Houston, Texas 77002 bracewell.com

HOUSTON

LONDON NEW YORK

REMITTANCE PAGE

Client: Hardy/Near Northside Redevelopment Authority Matter: Meeting Services	November 03, 2020 Invoice Number. 21893986
Matter No: 0037619.000003	
Total Fees	\$ 1,653.75
Total Expenses	\$ 27.00
Total Fees, Expenses and Charges	\$ 1,680.75
Total Current Billing for this Matter	\$ 1,680.75
Balance Forward	\$ 6,048.00
Please Remit Total Balance Due	\$ 7,728.75

PLEASE RETURN THIS REMITTANCE PAGE WITH YOUR PAYMENT

Wire Transfer Information

Wire to: Wells Fargo Bank, N.A. 420 Montgomery San Francisco, CA 94104

Name on Account: Bracewell LLP Bank Account No: 5436952757 ABA Number **(For Wire Transfers Only)** : 121000248; **(For ACH'S Only)**: 111900659 For International Wires Also Include Swift Code (for both US and Foreign Funds): **WFBIUS6S** Please include the invoice number as a reference when sending the wire. **21893986**

Courier Information
Wells Fargo Lockbox Services
P.O. Box 207486
2975 Regent Blvd
Irving, TX 75063

Credit Card Information: ht

https://www.e-billexpress.com/ebpp/Bracewell/

Bracewell LLP 711 Louisiana Street, Suite 2300 Houston, Texas 77002 bracewell.com

LONDON NEW YORK

SEATTLE

Hardy/Near Northside Redevelopment Authority Melissa Morton, Bookkeeper 1125 Cypress Station Drive Building H-4 Houston, TX 77090

<u>Date</u>

November 03, 2020 Invoice Number 21893992 BA: 04674 Clark Stockton Lord

Our Matter #:	0037619.000001 For Services Through October 31, 2020
	General Counsel

<u>Date</u>	Description	<u>Timekeeper</u>	<u>Hours</u>	<u>Rate</u>	<u>Amount</u>
10/13/20	Handle Pinckney Trail issues; review LAN agreement.	Clark Stockton Lord	1.00	400.00	400.00
Total Fee	s				\$ 400.00

Summary of Fees

Timekeeper	<u>Title</u>	<u>Hours</u>	<u>Rate</u>	Amount	
Clark Stockton Lord Total Summary of Fees	Partner	1.00 1.00	400.00	400.00 \$ 400.00	
	Expense Detai	I			
Cost	Description	<u>n</u>			<u>Amount</u>

10/09/20 Delivery Services/Messenger	FedEx ERS - Delivery Charges 2020-10-09 05755	16.09
	Ralph DeLeon / 05755 397360609498 714611115	
10/16/20 Delivery Services/Messenger	FedEx ERS - Delivery Charges 2020-10-16 05755	12.30
	Brenda Presser / Bracewell LLP 05755	
	795940990592 715315741	

Total Expenses	\$ 28.39
Total Fees, Expenses and Charges	\$ 428.39

Bracewell LLP 711 Louisiana Street, Suite 2300 Houston, Texas 77002 bracewell.com

AUSTIN CONNECTICUT DALLAS DUBAI HOUSTON LONDON NEW YORK SAN ANTONIO SEATTLE WASHINGTON, DC

REMITTANCE PAGE

Client: Hardy/Near Northside Redevelopment Authority Matter: General Counsel	November 03, 2020 Invoice Number. 21893992
Matter No: 0037619.000001	
Total Fees	\$ 400.00
Total Expenses	\$ 28.39
Total Fees, Expenses and Charges	\$ 428.39
Total Current Billing for this Matter	\$ 428.39
Balance Forward	\$ 1,200.00
Please Remit Total Balance Due	\$ 1,628.39

PLEASE RETURN THIS REMITTANCE PAGE WITH YOUR PAYMENT

Wire Transfer Information

Wire to: Wells Fargo Bank, N.A. 420 Montgomery San Francisco, CA 94104

Name on Account: Bracewell LLP Bank Account No: 5436952757 ABA Number **(For Wire Transfers Only)** : 121000248; **(For ACH'S Only)**: 111900659 For International Wires Also Include Swift Code (for both US and Foreign Funds): **WFBIUS6S** Please include the invoice number as a reference when sending the wire. **21893992**

Check Information	Courier Information
Bracewell LLP	Wells Fargo Lockbox Services
P.O. Box 207486	P.O. Box 207486
Dallas, TX 75320-7486	2975 Regent Blvd
Tax ID 74-1024827	Irving, TX 75063

Credit Card Information:

https://www.e-billexpress.com/ebpp/Bracewell/

Bracewell LLP 711 Louisiana Street, Suite 2300 Houston, Texas 77002 bracewell.com

DUBAI

LONDON NEW YORK

McCALL GIBSON SWEDLUND BARFOOT PLLC

Certified Public Accountants

13100 Wortham Center Drive Suite 235 Houston, Texas 77065-5610 (713) 462-0341 Fax (713) 462-2708 P. O. Box 29584 Austin, Texas 78755-5126 (512) 610-2209 E-Mail: <u>mgsb@mgsbpllc.com</u> <u>www.mgsbpllc.com</u>

October 8, 2020

Hardy/Near Northside Redevelopment Authority c/o Melissa C. Morton, CPA The Morton Accounting Services 1125 Cypress Station Drive Building H4 Houston, TX 77090

Client Number: 300-20

Audit of Hardy/Near Northside Redevelopment Authority as of and for the year ended June 30, 2020, including distribution of the report and meeting with the Board of Directors and receiving comments from the City of Houston on the draft audit.

Annual Audit Fee	\$	8,750.00
Postage, delivery and report production		250.00
Less Interim Billing		7,000.00
Balance Due	<u>\$</u>	2,000.00

We appreciate your business!

Chris Swedlund



Invoice

Date	Invoice #
11/11/2020	2120

Bill To

Hardy Near/Northside Redevelopment Auth 711 Louisiana St Suite 2300 Houston, TX 77002

				Terms	Due Date
				Net 30	12/11/2020
Serviced	Description		Hours	Rate	Amount
10/31/2020	Accounting/CPA Services and Investment Officer - Sep October	ptember and	2	900.00	1,800.00
10/31/2020	Audit report - Work with auditors on completion of aud financial statements and footnotes for report, meeting v and board member to discuss changes to audit report		21.01897	125.00	2,627.37
10/31/2020	Postage		1	14.22	14.22
The N 1125 C	ease Remit Payment to: forton Accounting Service ypress Station Dr. Bldg H-4 Houston, TX 77090		Total Paymer	nts/Credits	\$4,441.59 \$0.00
or v	ia the Intuit payment link in the email.		Balance	e Due	\$4,441.59

VVO

TIFWorks, LLC P.O. Box 10330 Houston, Texas 77206 (832)-978-5910 rdeleon1028@sbcglobal.net То

Date: 12/2/2020 Invoice # Number 17

Ed Reyes Chairman of the Board Hardy/Near Northside Redevelopment Authority Tax Increment Investment Zone Number Twenty-One, City of Houston

Salespers	on Job		Payment Terms
Ralph De Leon	Hardy/Near Northside Redevelopment Authority General Consulting Services 09/20/2020thru 12/2/2020		Due Upon Receipt
Qty	Description	Unit Price	Line Total
Labor (Hours)	Meetings, Travel, Mileage, Electronic Correspondence and Telephone Calls:		
4	Electronic and telephonic correspondence September 9, 2020 thru December 2, 2020, primarily with Gauge Engineering related to Infrastructure Study, METRO related to various Tracks on Main Street, Planning Commission Transit Orientated Development and Walkable Places Guidelines, BBCVA, Bracewell and various Board Members.	\$150.00	\$600.00
.75	9/24 - Coordination of documents requiring signature of Chairman including mileage and travel.	\$150.00	\$112.50
2	9/25 - Retrieval and review of TxDOT North Highway Improvement Project - Final Environmental Impact Statement and various related including Bicyclist and Pedestrian Accommodations.	\$150.00	\$300.00
2.25	10/6 - Collate, package and processing of Minutes and various documents needed for the permanent files of the Authority requiring signatures of Chairman and Secretary, including mileage, travel to Ed, Sylvia and US Post Office, postage to Bracewell.	\$150.00	\$337.50
3.5	10/16 - Document review, preparation for and attendance of Field Reconnaissance with Gauge, Jorge and Daniel of entire alignment Pickney Trail including mileage and travel.	\$150.00	\$528.50
1.25	10/29 - City of Houston Planning Commission Public Meeting regarding Walkable Places and Transit Orientated Development Guidelines and Recommendations for Lorraine Hogan alignment, per Ordinance 2020-686.	\$150.00	\$187.50
3.75	10/30 - Download, assembly of documents into binder and review various Ordinances, Summary Documents, Guidelines related to Transit Orientated Development and Walkable Places per Planning Department Guidelines.	\$150.00	\$562.50
3.5	11/5 - Preparation for and participation on Conference Call with Bracewell, Board Committee Members and METRO regarding License Agreement and various Tracks on Main Street owned by METRO.	\$150.00	\$525.00
2.5	11/17 - Field Reconnaissance related to METRO owned parcels and existing tracks along Main Street with Daniel, review of various documents/maps provided by METRO, including mileage and travel.	\$150.00	\$375.00
5	11/6 – 11/19 - Coordination with Accountant, and BBVA, document distribution, document retrieval and hand delivery and discussion with BBVA Bank related to removal of Lucky B. and Richard C. from various Authority Accounts and addition of new authorized signers including Elia, Jorge, Monte and Daniel, including mileage and travel.	\$150.00	\$750.00
	Total		\$4,278.50

Make all checks payable to TIFWorks, LLC

Thank you for your business!

TAB

FIVE

PROGRESS REPORT

JANUARY 2021 HARDY/NEAR NORTHSIDE REDEVELOPMENT AUTHORITY/TIRZ 21



TASK ORDER #1: ON-CALL CONTRACT

Activities This Period:

• N/A

TASK ORDER #2: CAPITAL IMPROVEMENT PLAN DEVELOPMENT

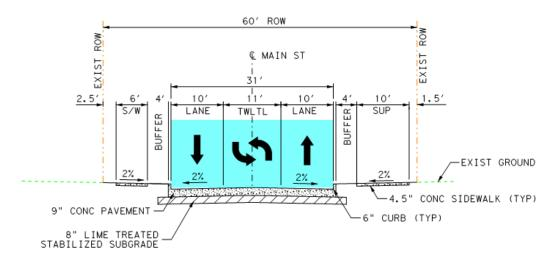
Activities This Period:

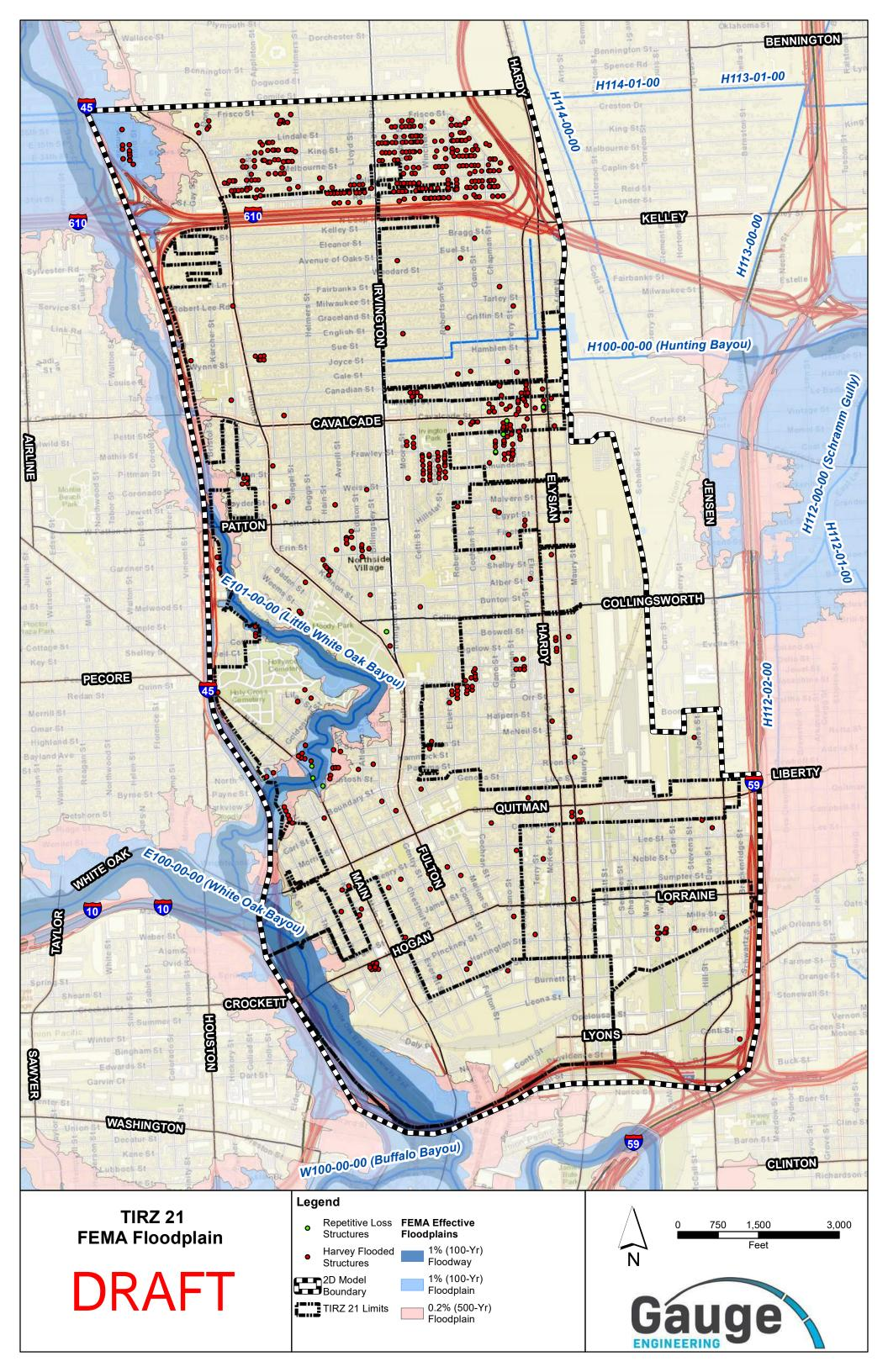
- Drainage Analysis
 - Gauge has built an "interim" 2D model to represent existing conditions. Includes Atlas 14 rainfall and land use data.
 - Developed ponding inundation maps to show model results.
 - Currently incorporating storm sewer, roadside ditches, and inlets into the 2D model for a more complete evaluation of Existing Conditions
- Mobility Analysis
 - Developed Mobility Factbook that include.
 - ADT and trips data within TIRZ 21
 - Commute Characteristics
 - Existing Mobility Network and Pavement Conditions
 - NHHIP Vision Plan
 - Transit Network
 - Bikeway Network
 - Safety Crash Data Vehicular, Ped and Bike

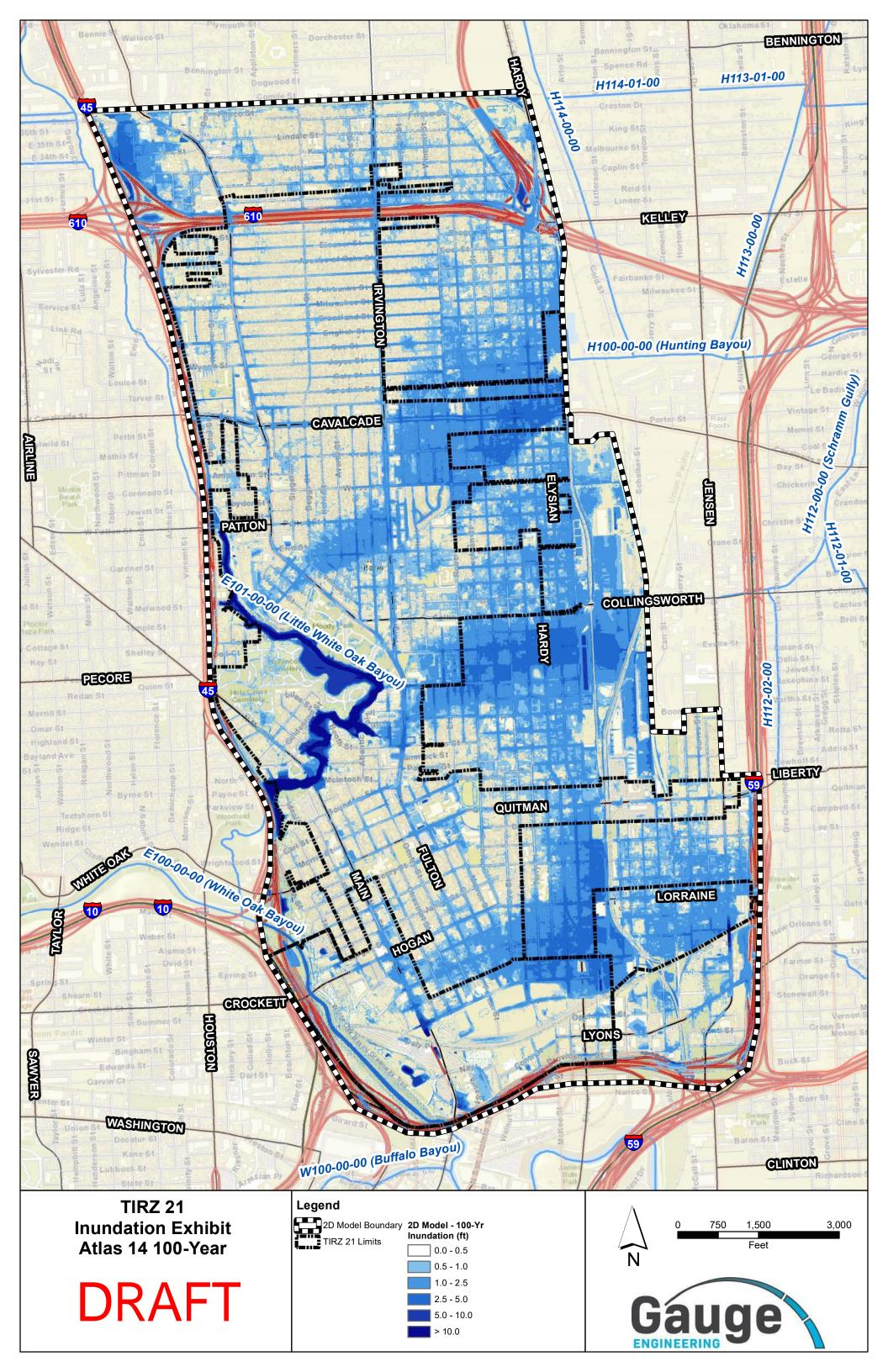
TASK ORDER #3: MAIN STREET PED/BIKE IMPROVEMENTS

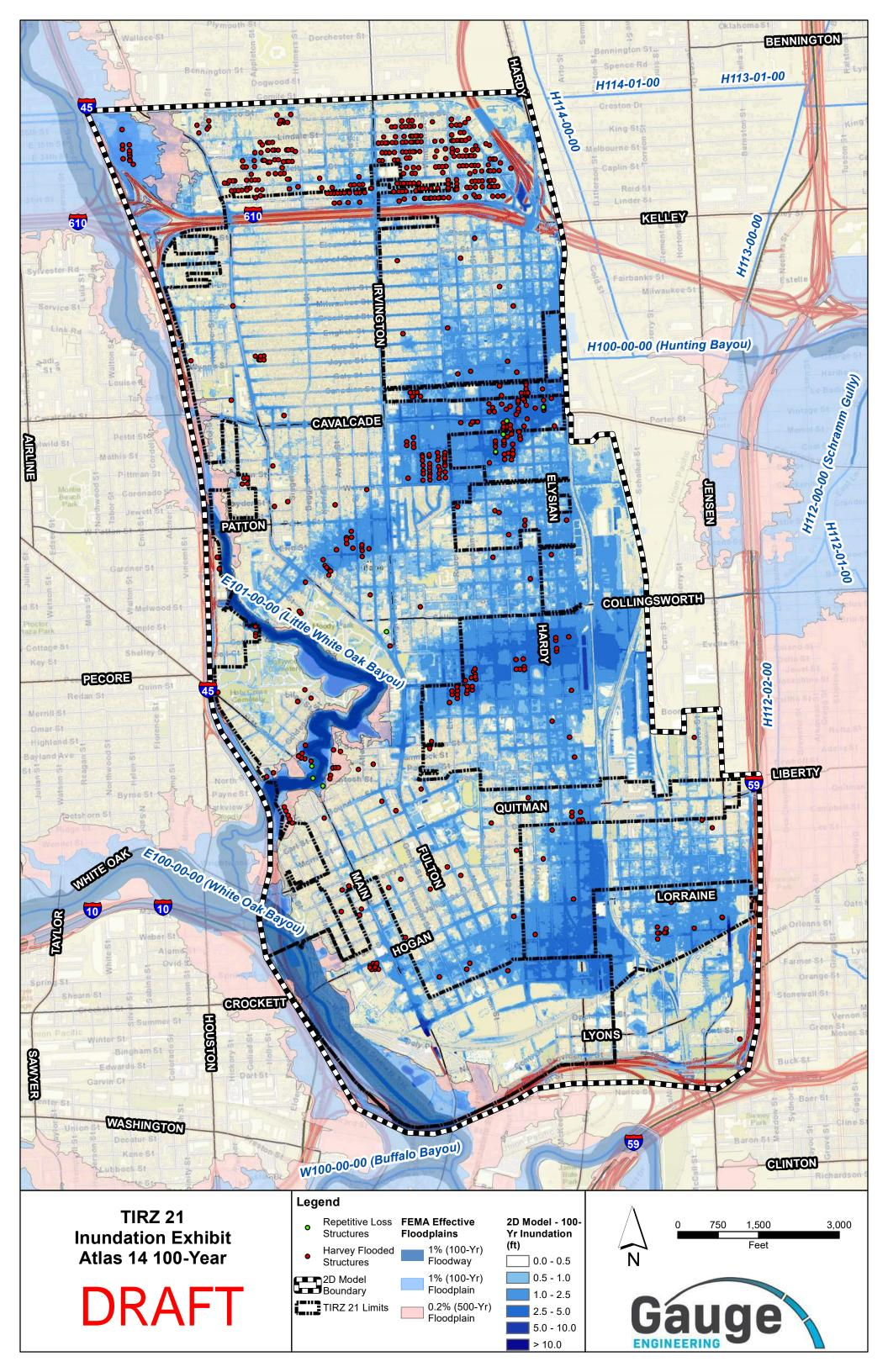
Activities This Period:

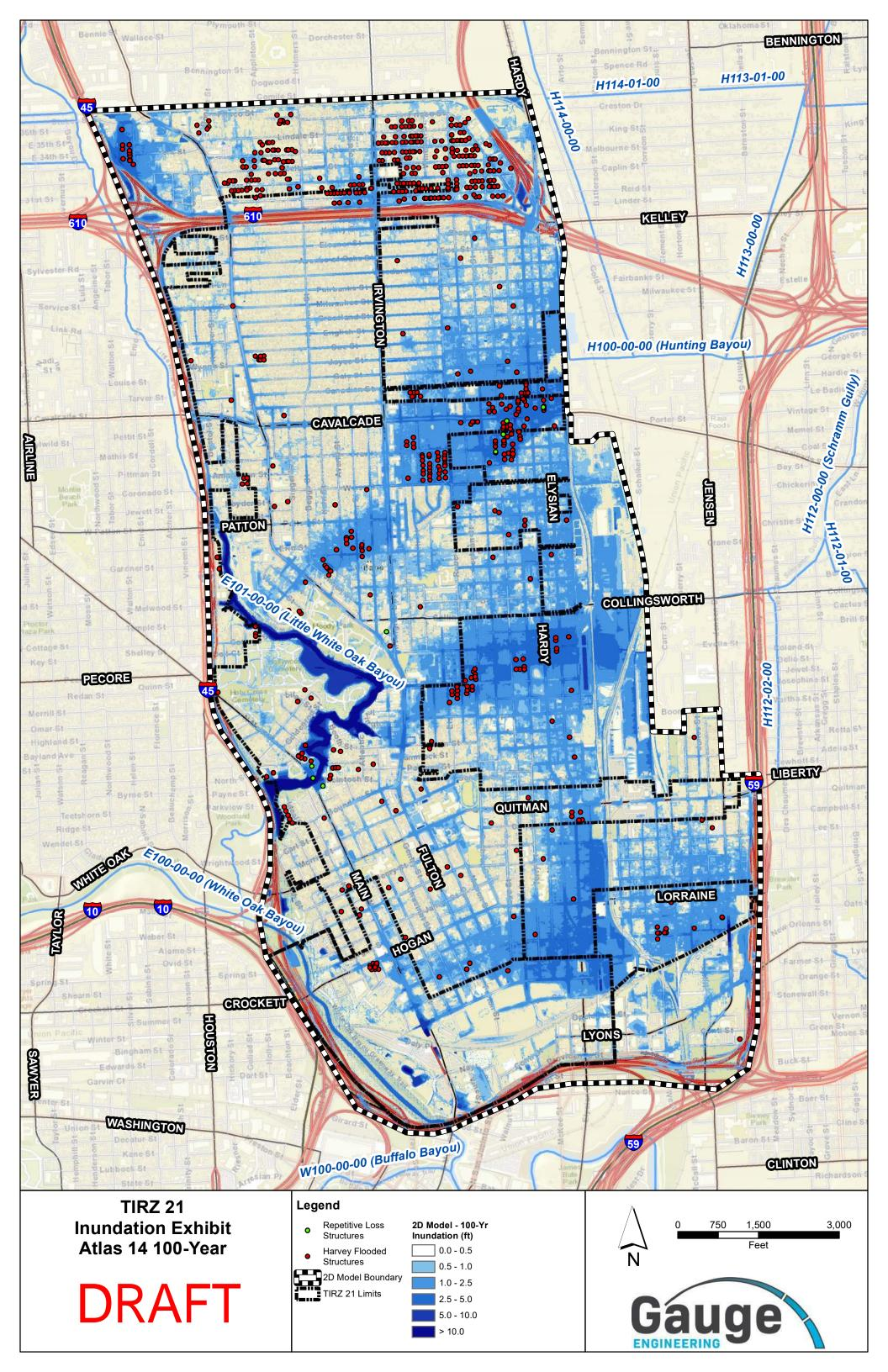
- Evaluated multiple typical sections that are pedestrian and bicycle friendly and aligns with Houston's Vision Zero Plan
- Developed a schematic for preferred typical section.
- Obtained plans and info on ongoing City projects.

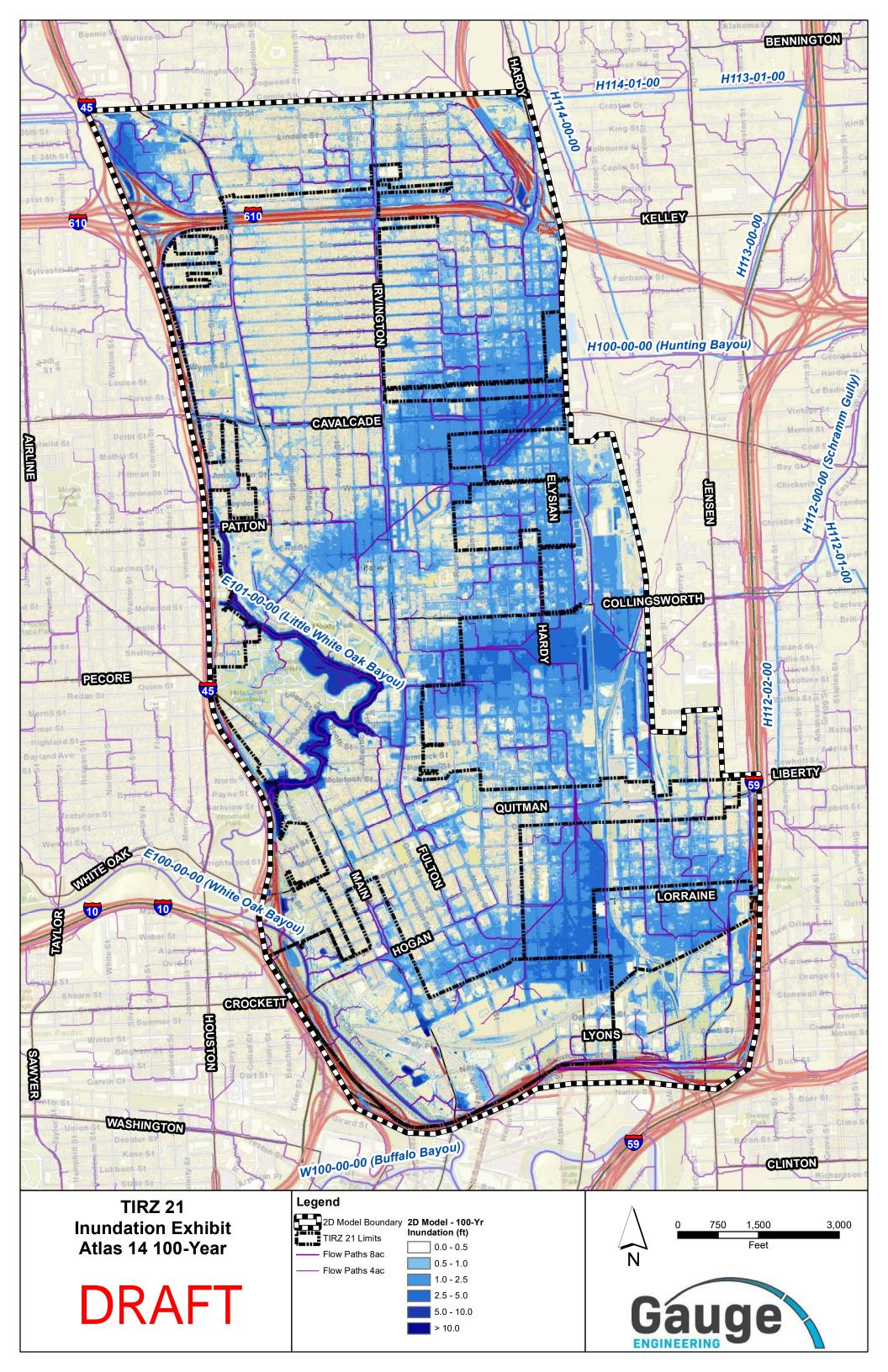


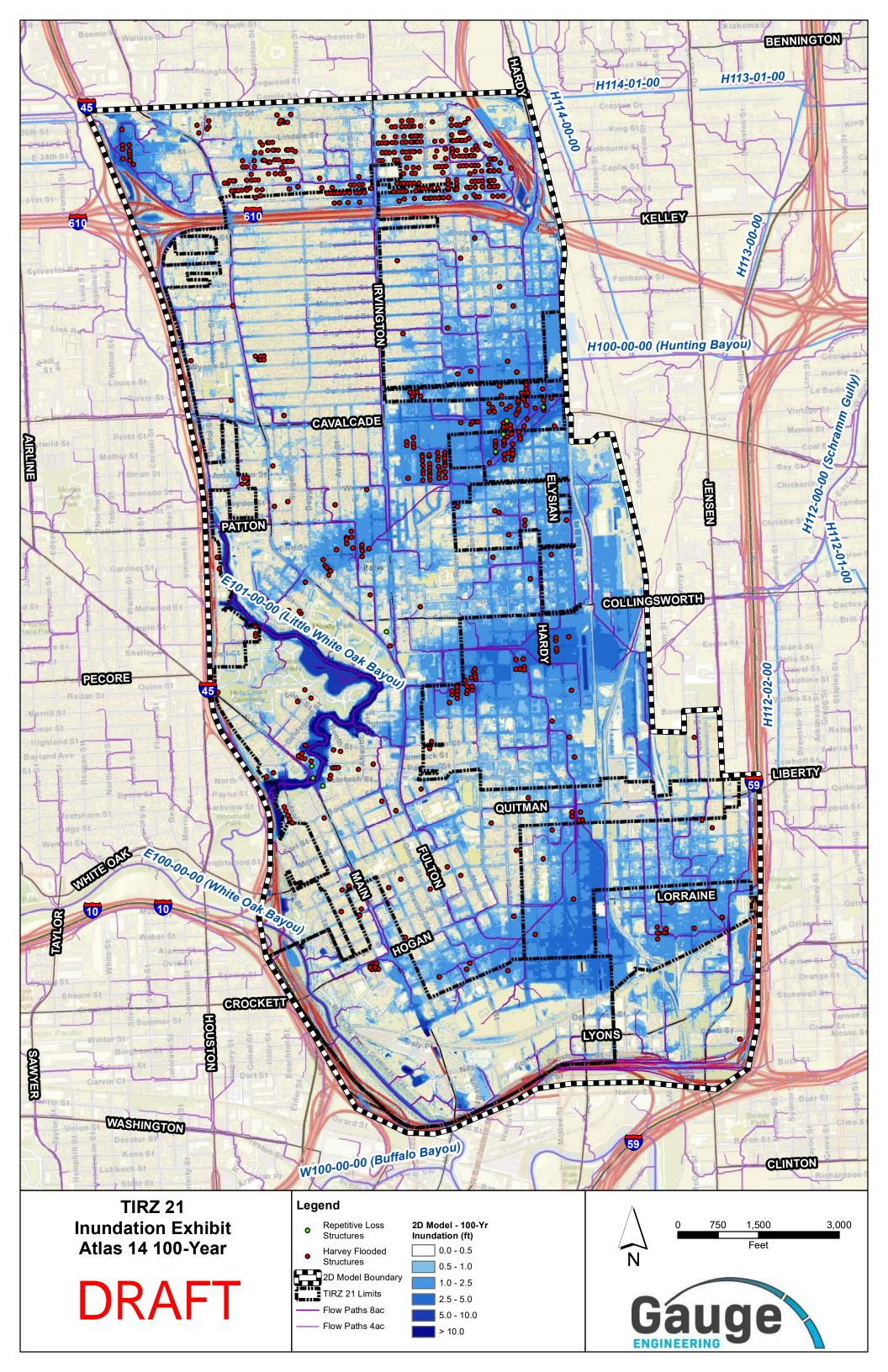


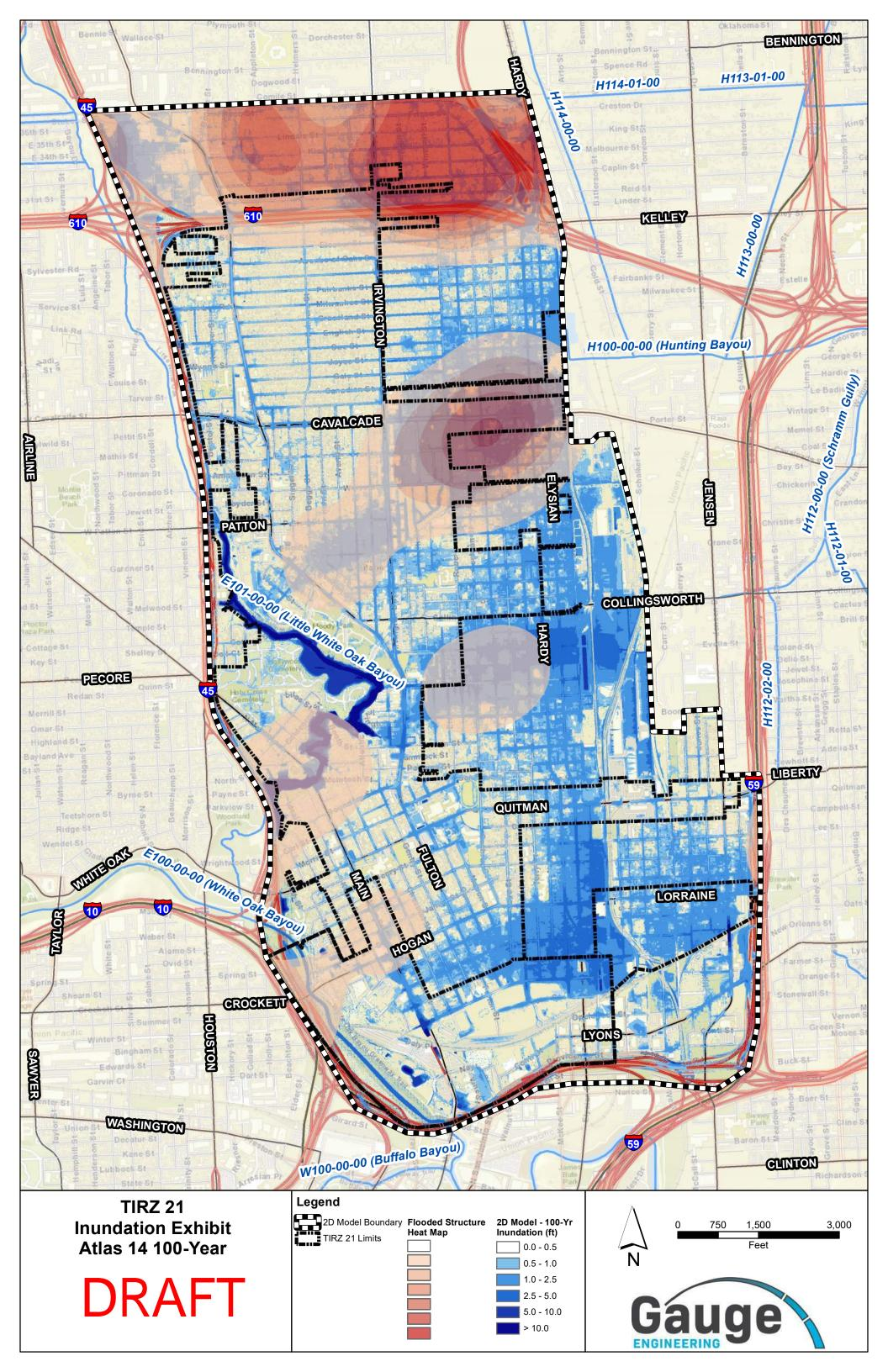














TIRZ 21 Hardy/Near Northside Redevelopment Authority

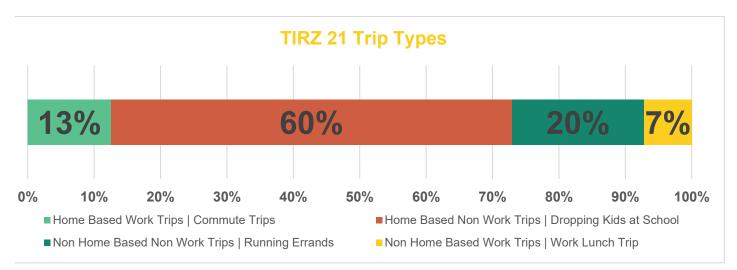
Capital Improvement Plan (CIP) Development **MOBILITY ASSESSMENT**

Board Update - January 22, 2021



ALL TRIPS

Daily Trips include more than home-to-work (commute) trips.Below is a breakdown of four trips types.



Trip Distance Distribution

For All Trips	СОН	Study Area (IH10, IH69, IH45, IH610)
0-1 miles	7%	4%
1-3 miles	25%	22%
3-5 miles	19%	25%
5-10 miles	25%	29%
10+ miles	24%	21%

• Short trips are trips that are **3 miles** or less.

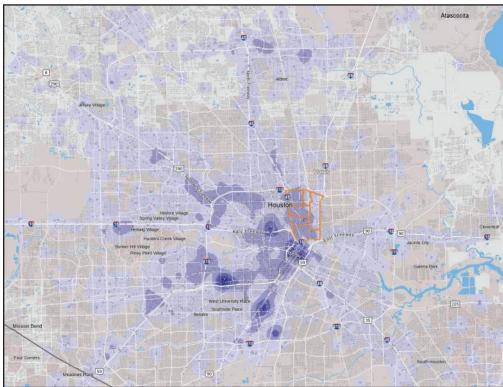
- 26% of trips originating in the Study Area are short trips.
- Shorts trips are trips that can be walked or biked
- Home-based non-work trips (the most common trip type) have the highest percentage of short trips **31%**.

Home-based Non-work Trips	СОН	Study Area (IH10, IH69, IH45, IH610)
0-1 miles	7%	5%
1-3 miles	30%	27%
3-5 miles	21%	28%
5-10 miles	25%	28%
10+ miles	17%	12%

	WALK	BIKE
5 min	0.25 miles	1 mile
10 min	0.5 miles	2 miles
15 min	0.75 miles	3 miles
20 min	1 mile	4 miles

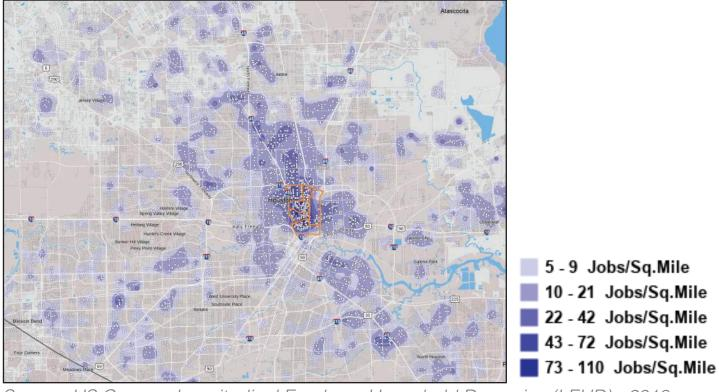
COMMUTE CHARACTERISTICS

Where Residents Work



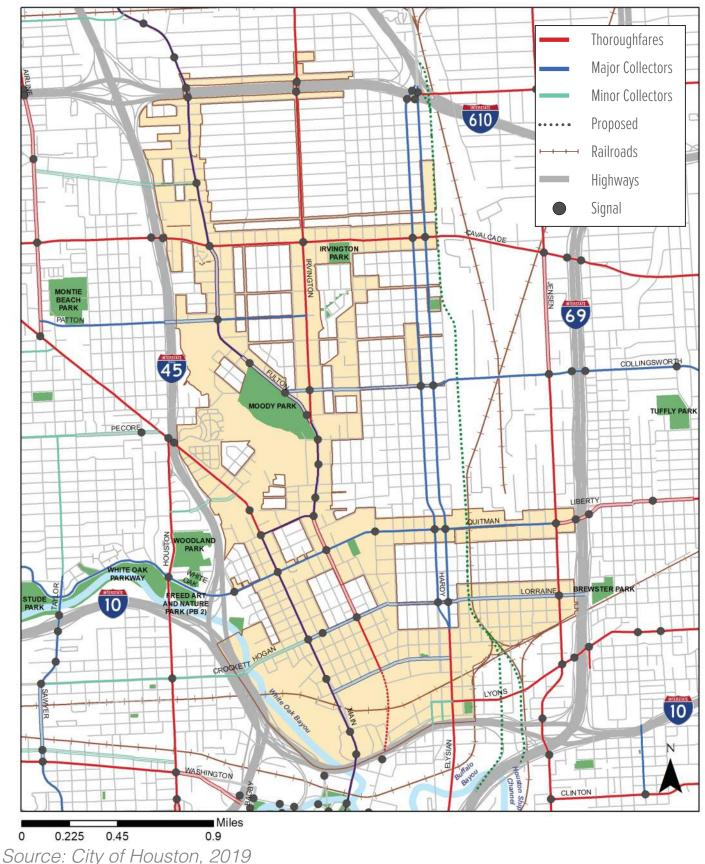
5 - 41 Jobs/Sq.Mile 42 - 149 Jobs/Sq.Mile 150 - 331 Jobs/Sq.Mile 332 - 584 Jobs/Sq.Mile 585 - 911 Jobs/Sq.Mile

Where Workers Live



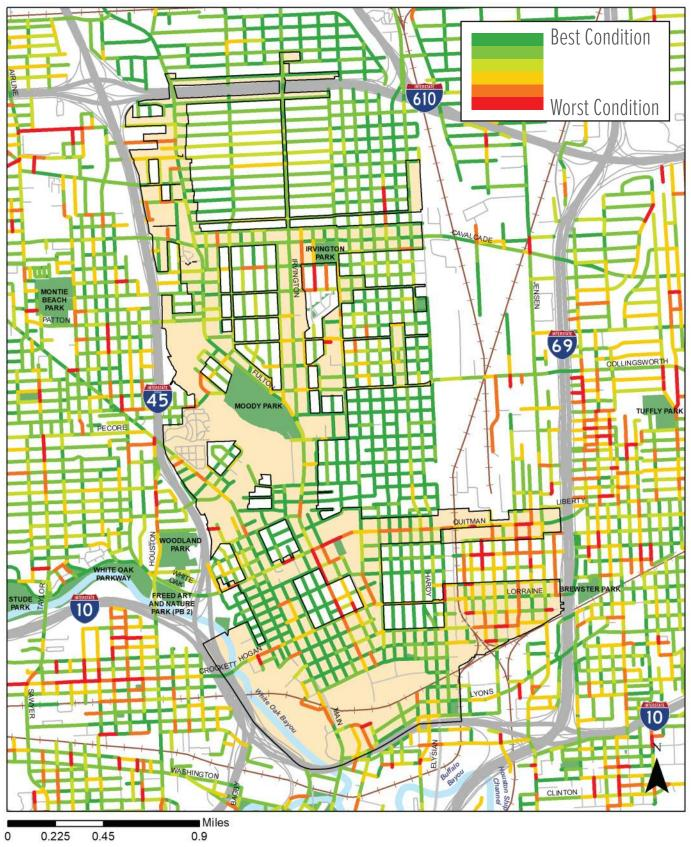
Source: US Census, Longitudinal Employer-Household Dynamics (LEHD), 2018

EXISTING MOBILITY NETWORK ROADWAY NETWORK



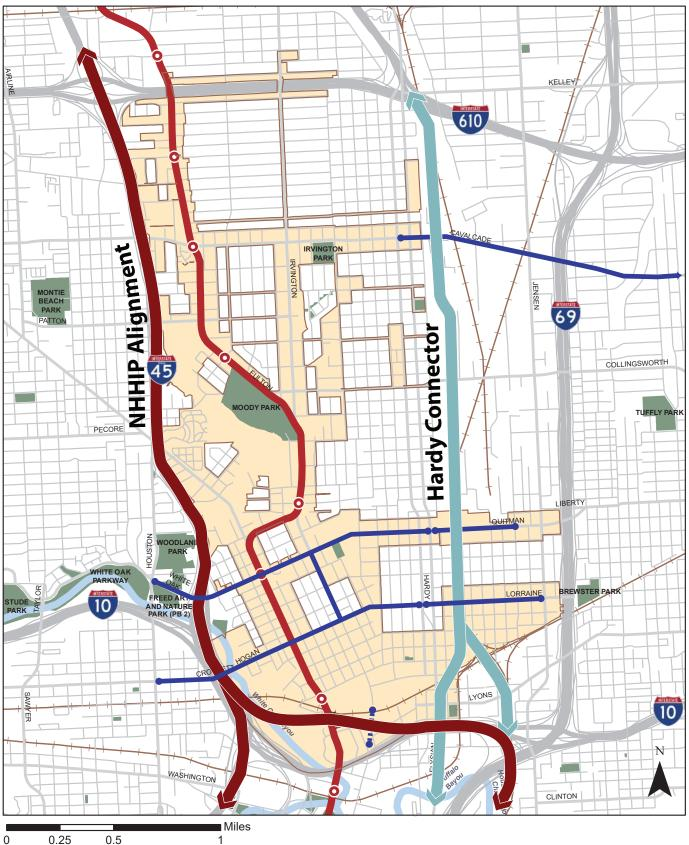
TIRZ 21 Capital Improvement Plan Development | Mobility Assessment

EXISTING MOBILITY NETWORK PAVEMENT CONDITION

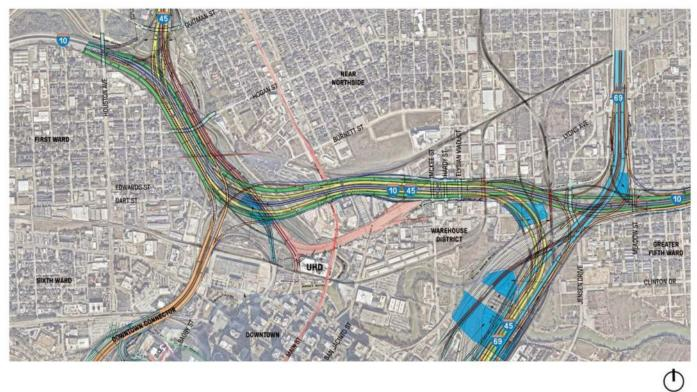


Source: City of Houston, 2016 TIRZ 21 Capital Improvement Plan Development | Mobility Assessment

NORTH HOUSTON HIGHWAY IMPROVEMENT PROJECT (NHHIP)



NORTH HOUSTON HIGHWAY IMPROVEMENT PROJECT (NHHIP) NHHIP Segment 3 Overlay



NHHIP Segment 3 - Vision Plan



Source: City of Houston, 2018 TIRZ 21 Capital Improvement Plan Development | Mobility Assessment

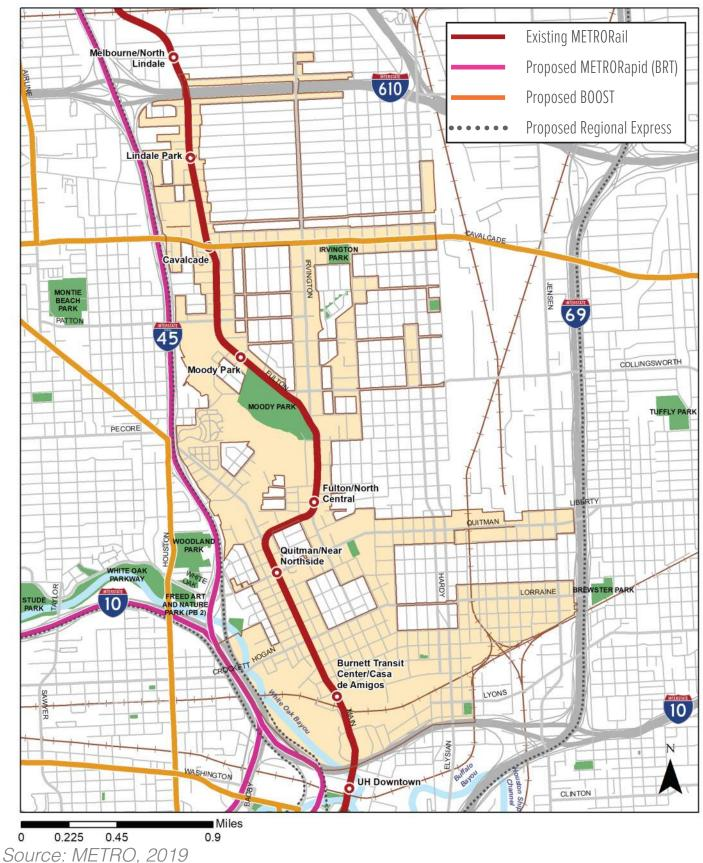
EXISTING MOBILITY NETWORK TRANSIT NETWORK



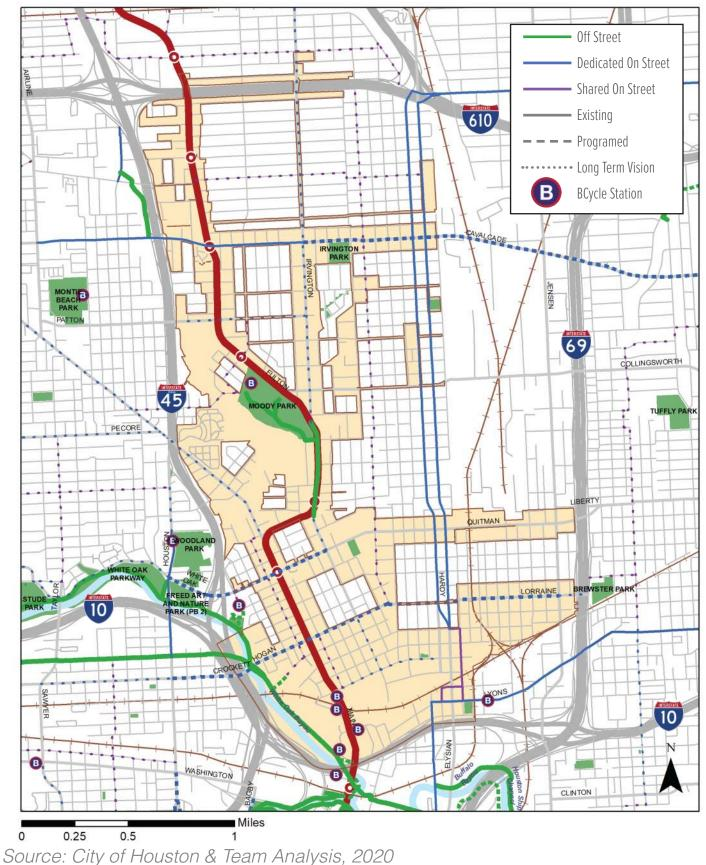
Source: METRO, October 2019

TIRZ 21 Capital Improvement Plan Development | Mobility Assessment

PLANNED PROJECTS TRANSIT: METRONEXT



EXISTING MOBILITY NETWORK BIKEWAY NETWORK



TIRZ 21 Capital Improvement Plan Development | Mobility Assessment

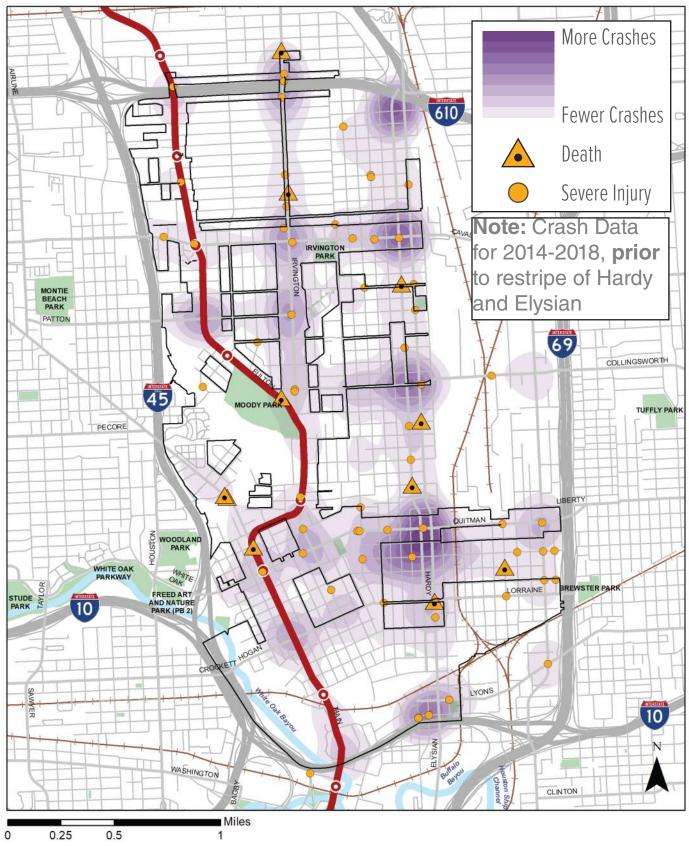
EXISTING MOBILITY NETWORK SUMMARY SAFETY ASSESSMENT

2014-2018 Summary

TIRZ 21	Study Area (IH10, IH69, IH45, IH610)
1689	2517
5	10
48	63
31	38
51	66
0	1
3	3
	1689 5 48 31 51 0

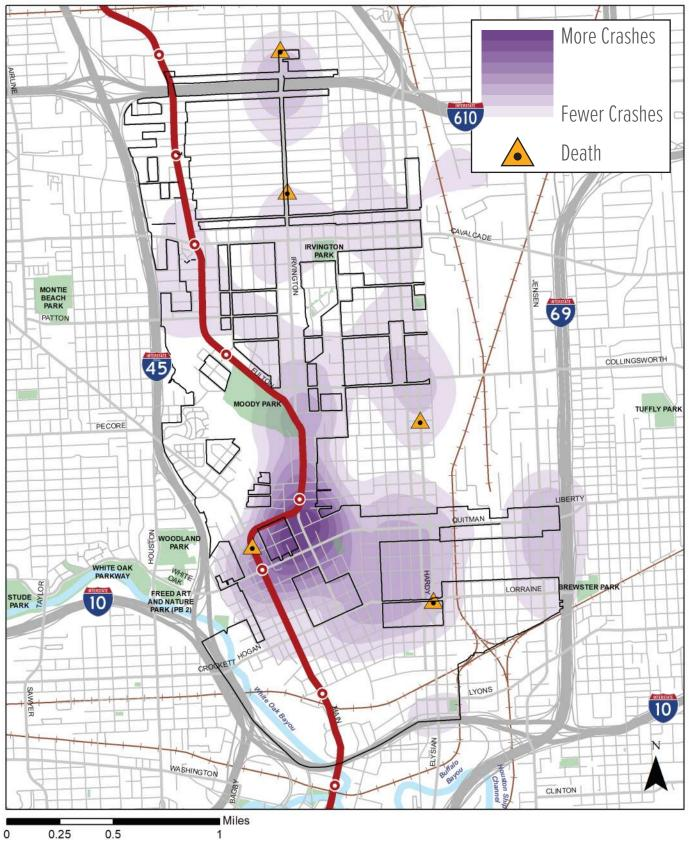
By Year Assessment	20	14	20	15	20	16	20	17	20	18
	TIRZ 21	Study Area								
Total Crashes	309	441	357	543	371	568	316	466	336	499
Total Deadly Crashes	1	3	3	5	1	1	0	1	0	0
Total Crashes with Serious Injuries	10	10	9	15	9	15	10	12	10	11
Total Bicyclist Crashes	7	8	6	7	8	11	7	8	3	4
Total Pedestrian Crashes	10	11	10	13	10	14	11	17	10	11
Total Deadly Bicyclist Crashes	0	1	0	0	0	0	0	0	0	0
Total Deadly Pedestrian Crashes	1	1	2	2	0	0	0	0	0	0

EXISTING MOBILITY NETWORK SAFETY | ALL CRASHES



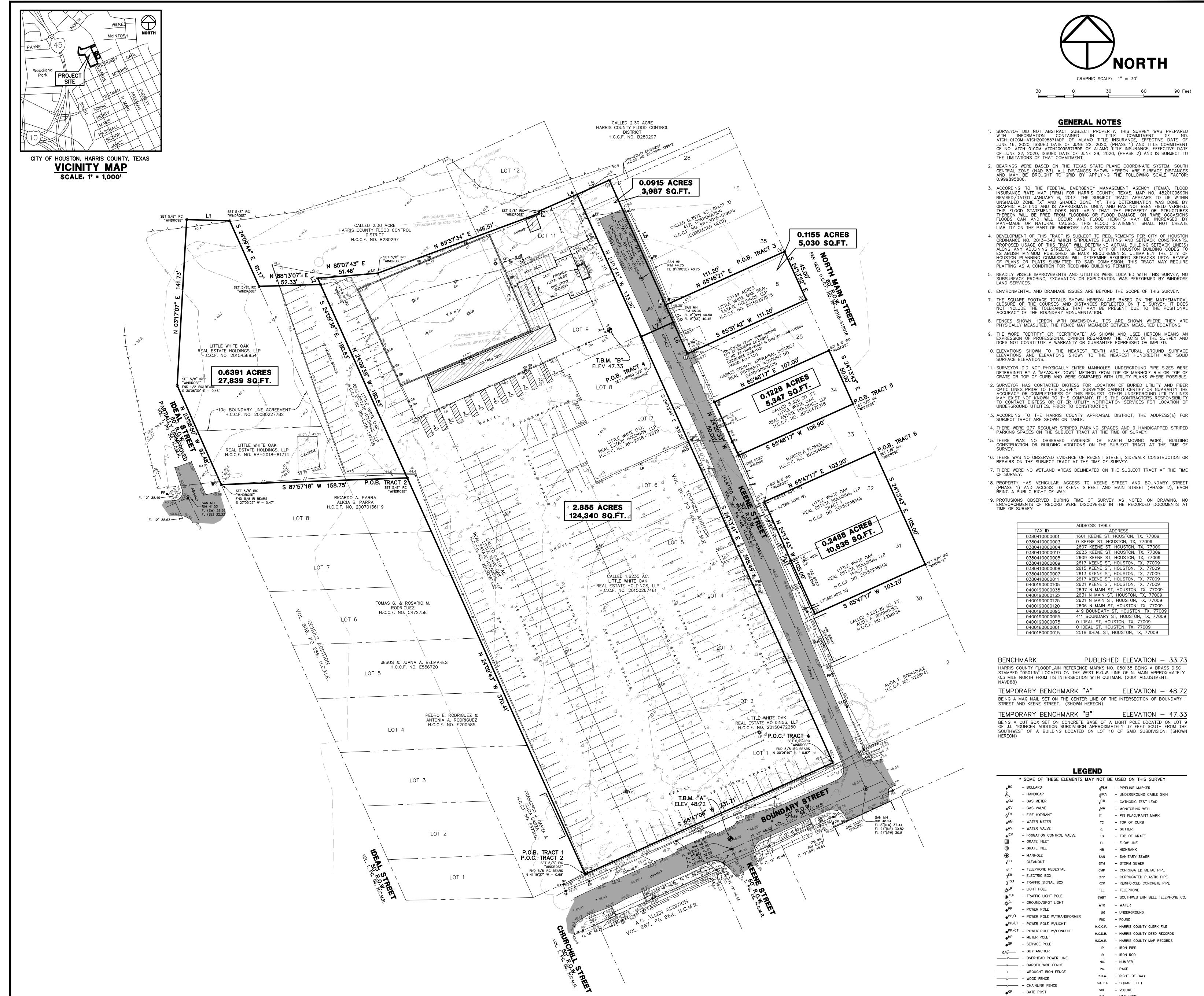
Source: TxDOT CRIS Database, 2014-2018 TIRZ 21 Capital Improvement Plan Development | Mobility Assessment

EXISTING MOBILITY NETWORK SAFETY | PED&BIKE CRASHES



Source: TxDOT CRIS Database, 2014-2018 TIRZ 21 Capital Improvement Plan Development | Mobility Assessment TAB

SIX



F.C. - FILM CODE (P) – PER PLANS B.L. – BUILDING LINE APPROX. - APPROXIMATE U.E. – UTILITY EASEMENT ____^__ − HIGHBANK TREE/SHRUB d – SIGN S – SET 5/8" IRC "WINDROSE"

ACREAGE/SQ. FOOTAGE TOTALS 2.855 ACRES 124,340 SQ. FT. PHASE 1

PHASE 2	0.6391 ACRES	27,839 SQ. FT.
PHASE 2	0.1155 ACRES	5,030 SQ. FT.
PHASE 2	0.0915 ACRES	3,987 SQ. FT.
PHASE 2	0.1228 ACRES	5,347 SQ. FT.
PHASE 2	0.2488 ACRES	10,836 SQ. FT.
PHASE 1 TOTAL	2.855 ACRES	124,340 SQ. FT.
PHASE 2 TOTAL	1.218 ACRES	53,039 SQ. FT.
OVERALL TOTAL	4.073 ACRES	177,379 SQ. FT.

	LINE TABLE					
LINE	BEARING	DISTANCE				
L1	S 88°10'19" E	36.72'				
L2	N 24°12'10" W	5.75'				
L3	N 01°53'37"W	1.80'				
L4	N 66°11'23" E	35.65'				
L5	S 24°13'41" E	116.84'				
L6	N 24°13'41" W	29.47'				
L7	S 65°46'13" W	29.99'				
L8	N 66°11'23" E	29.99'				
L9	N 24°13'41" W	16.00'				

PHASE 1 DESCRIPTION OF 2.855 AC. / 124,340 SQ. FT.

A TRACT OR PARCEL CONTAINING 2.855 ACRES OR 124,340 SQUARE FEET OF LAND SITUATED IN THE J. AUSTIN SURVEY, ABSTRACT NUMBER (NO.) 1, HARRIS COUNTY, TEXAS, BEING ALL OF LOTS 1-10, J.I. ADDITION, MAP OR PLAT THEREOF RECORDED UNDER VOLUME BEING ALL OF LOTS 1–10, J.I. ADDITION, MAP OR PLAT THEREOF RECORDED UNDER VOLUME (VOL.) 267, PAGE (PG.) 148, HARRIS COUNTY MAP RECORDS (H.C.M.R.) CONVEYED TO LITTLE WHITE OAK REAL ESTATE HOLDINGS, LLP, AS RECORDED UNDER HARRIS COUNTY CLERK'S FILE (H.C.C.F.) NO(s). 20150472250 AND RP-2018-72629, BEING ALL OF A CALLED 1.6235 ACRE TRACT CONVEYED TO LITTLE WHITE OAK REAL ESTATE HOLDINGS, LLP, AS RECORDED UNDER H.C.C.F. NO. 20150267481, BEING OUT OF AND PART OF A CALLED 0.7456 ACRE TRACT CONVEYED TO LITTLE WHITE OAK REAL ESTATE HOLDINGS, LLP, AS RECORDED UNDER H.C.C.F. NO. 20150287575 AND BEING ALL OF A CALLED 0.6116 ACRE TRACT CONVEYED TO LITTLE WHITE OAK REAL ESTATE HOLDINGS, LLP, AS RECORDED UNDER H.C.C.F. NO. 20150287575 AND BEING ALL OF A CALLED 0.6116 ACRE TRACT CONVEYED TO LITTLE WHITE OAK REAL ESTATE HOLDINGS, LLP, AS RECORDED UNDER H.C.C.F. NO. 20150287575 AND BEING ALL OF A CALLED 0.6116 ACRE TRACT CONVEYED TO LITTLE WHITE OAK REAL ESTATE HOLDINGS, LLP, AS RECORDED UNDER H.C.C.F. NO. 20150287575 AND BEING ALL OF A CALLED 0.6116 ACRE TRACT CONVEYED TO LITTLE WHITE OAK REAL ESTATE HOLDINGS, LLP, AS RECORDED UNDER H.C.C.F. NO. 20150267535, WITH SAID 2.855 ACRE TRACT BEING MORE PARTICULARLY DESCRIBED BY METES AND BOUNDS AS FOLLOWS, WITH ALL BEARINGS BASED ON THE TEXAS STATE PLANE COORDINATE SYSTEM, SOUTH CENTRAL ZONE (NAD 83):

BEGINNING AT A CAPPED 5/8 INCH IRON ROD SET ON THE NORTHWEST RIGHT-OF-LINE (R.O.W.) OF BOUNDARY STREET (50 FEET WIDE) AS RECORDED UNDER VOL. 1, PG. 56 H.C.M.R. FOR THE SOUTHEAST CORNER OF A TRACT OF LAND CONVEYED TO FRANCISCO J. GARZA AND ALICIA GARZA AS RECORDED UNDER H.C.C.F. NO. F373503 AND THE SOUTHWEST CORNER OF THE HEREIN DESCRIBED TRACT, FROM WHICH A CAPPED 5/8 INCH IRON ROD FOUND BEARS FOR REFERENCE NORTH 41 DEG. 19. MON. 37 MIN. WEST - 0.68

THENCE, ALONG THE SOUTHWEST LINE OF SAID 0.6116 ACRE TRACT THE FOLLOWING THREE (3) COURSES AND DISTANCES;

NORTH 24 DEG. 09 MIN. 43 SEC. WEST, A DISTANCE OF 370.41 FEET TO A CAPPED 5/8 INCH IRON ROD STAMPED "WINDROSE" SET FOR THE NORTHEAST CORNER OF A TRACT OF LAND CONVEYED TO RICARDO A. AND ALICIA B. PARRA, AS RECORDED UNDER H.C.C.F. NO. 20070136119 AND AN ANGLE POINT;

NORTH 24 DEG. 09 MIN. 38 SEC. WEST, A DISTANCE OF 180.83 FEET TO A CAPPED 5/8 INCH IRON ROD STAMPED "WINDROSE" SET FOR THE NORTHEAST CORNER OF A TRACT OF LAND CONVEYED TO LITTLE WHITE OAK REAL ESTATE HOLDING, LLP, AS RECORDED UNDER H.C.C.F. NO. RP-2016-197516 AND FOR AN ANGLE POINT;

3. NORTH 24 DEG. 12 MIN. 10 SEC. WEST, A DISTANCE OF 5.75 TO A CAPPED 5/8 INCH IRON ROD SET FOR THE NORTHWEST CORNER OF SAID 0.6116 ACRE TRACT AND OF THE HEREIN DESCRIBED TRACT;

THENCE, ALONG THE SOUTHEAST LINE OF A CALLED 2.30 ACRE TRACT CONVEYED TO HARRIS COUNTY FLOOD CONTROL DISTRICT, AS RECORDED UNDER H.C.C.F. NO. B280297 THE FOLLOWING FOUR (4) COURSES AND DISTANCES;

1. NORTH 85 DEG. 07 MIN. 43 SEC. EAST, A DISTANCE OF 51.46 TO A CAPPED 5/8 INCH IRON ROD SET FOR AN INTERIOR CORNER;

NORTH 69 DEG. 37 MIN. 34 SEC. EAST, A DISTANCE OF 146.51 TO A CAPPED 5/8 INCH IRON ROD SET FOR AN INTERIOR CORNER;

3. NORTH 01 DEG. 53 MIN. 37 SEC. WEST, A DISTANCE OF 1.80 TO A CAPPED 5/8 INCH IRON ROD SET FOR AN ANGLE POINT;

4. NORTH 66 DEG. 11 MIN. 23 SEC. EAST, A DISTANCE OF 35.65 TO A CAPPED 5/8 INCH IRON ROD FOR THE NORTHEAST CORNER OF THE HEREIN DESCRIBED TRACT;

DESCRIPTION OF 0.6391 AC. / 27,839 SQ. FT.

A TRACT OR PARCEL CONTAINING 0.6391 ACRES OR 27,839 SQUARE FEET OF LAND BEING SITUATED IN THE J. AUSTIN SURVEY, ABSTRACT NO. 1, HARRIS COUNTY, TEXAS, BEING ALL OF A CALLED 0.3245 ACRE TRACT CONVEYED TO LITTLE WHITE OAK REAL ESTATE OF A CALLED 0.3245 ACRE TRACI CONVEYED IO LITILE WHILE UAK REAL ESTATE HOLDINGS, LLP, AS RECORDED UNDER HARRIS COUNTY CLERK'S FILE (H.C.C.F.) NO. 2015436954, A TRACT OF LAND CONVEYED TO LITTLE WHITE OAK REAL ESTATE HOLDINGS, LLP, CONVEYED TO LITTLE WHITE OAK REAL ESTATE HOLDINGS, LLP, AS RECORDED UNDER H.C.C.F. NO. RP-2018-81714, AND A TRACT OF LAND CONVEYED TO LITTLE WHITE OAK REAL ESTATE HOLDINGS, LLP, AS RECORDED UNDER H.C.C.F. NO. RP-2016-197516, WITH SAID 0.6391 ACRE TRACT BEING MORE PARTICULARLY DESCRIBED BY METES AND BOUNDS AS FOLLOWS, WITH ALL BEARINGS BASED ON THE TEXAS STATE PLANE COORDINATE SYSTEM SOUTH CENTRAL ZONE (NAD 83): SYSTEM, SOUTH CENTRAL ZONE (NAD 83):

COMMENCING AT A CAPPED 5/8 INCH IRON ROD SET ON THE NORTHWEST RIGHT-OF-LINE (R.O.W.) OF BOUNDARY STREET (50 FEET WIDE) AS RECORDED UNDER VOL. 1, PG. 56 H.C.M.R. FOR THE SOUTHEAST CORNER OF A TRACT OF LAND CONVEYED TO FRANCISCO J. GARZA AND ALICIA GARZA AS RECORDED UNDER H.C.C.F. NO. F373503 AND THE SOUTHWEST CORNER OF A CALLED 0.6116 ACRE TRACT CONVEYED TO LITTLE WHITE OAK REAL ESTATE HOLDINGS, LLP, AS RECORDED UNDER H.C.C.F. NO. 20150267535, FROM WHICH A CAPPED 5/8 INCH IRON ROD FOUND BEARS FOR REFERENCE NORTH 41 DEG. 19. MON. 37 MIN. WEST - 0.68 FEET;

THENCE, NORTH 24 DEG. 09 MIN. 43 SEC. WEST, ALONG THE SOUTHWEST LINE OF SAID 0.6116 ACRE TRACT, A DISTANCE OF 370.41 FEET TO A CAPPED 5/8 INCH IRON ROD STAMPED "WINDROSE" SET FOR THE NORTHEAST CORNER OF A TRACT OF LAND CONVEYED TO RICARDO A. AND ALICIA B. PARRA, AS RECORDED UNDER H.C.C.F. NO. 20070136119, THE POINT OF BEGINNING AND SOUTHEAST CORNER OF THE HEREIN DESCRIBED TRACT;

THENCE, SOUTH 87 DEG. 57 MIN. 18 SEC. WEST, ALONG THE NORTH LINE OF SAID RICARDO A. PARRA TRACT, A DISTANCE OF 158.75 FEET TO A CAPPED 5/8 INCH IRON ROD SET ON THE NORTHEAST R.O.W. LINE OF IDEAL STREET (50 FEET WIDE) AS RECORDED UNDER VOL. 1, PG. 56, H.C.M.R. FOR THE NORTHWEST CORNER OF SAID RICARDO A. PARRA TRACT AND SOUTHWEST CORNER OF THE HEREIN DESCRIBED TRACT, FROM WHICH A 5/8 INCH IRON ROD FOUND BEARS FOR REFERENCE SOUTH 27 DEG. 05 MIN. 27 SEC. WEST - 0.47 FEET;

THENCE, NORTH 23 DEG. 56 MIN. 50 SEC. WEST, ALONG THE NORTHEAST R.O.W. LINE OF SAID IDEAL STREET, A DISTANCE OF 92.48 FET TO A CAPPED 5/8 INCH. IRON ROD STAMPED "WINDROSE" SET FOR AND ANGLE POINT, FROM WHICH A CAPPED 1/2 INCH IRON ROD FOUND BEARS FOR REFERENCE SOUTH 30 DEG. 06 MIN. 39 SEC. EAST – 0.46 FEET;

THENCE, NORTH 03 DEG. 17 MIN. 07 SEC. EAST, CONTINUING ALONG THE NORTHEAST R.O.W. LINE OF SAID IDEAL STREET, A DISTANCE OF 141.73 FEET TO A CAPPED 5/8 INCH IRON ROD STAMPED "WINDROSE" SET ON A SOUTH LINE OF A CALLED 2.30 ACRE TRACT CONVEYED TO HARRIS COUNTY FLOOD CONTROL DISTRICT, AS RECORDED UNDER H.C.C.F. NO. B280297 FOR THE NORTHWEST CORNER OF SAID 0.3245 ACRE TRACT AND OF THE HEREIN DESCRIBED TRACT:

THENCE, ALONG THE SOUTH LINE OF SAID 2.30 ACRE TRACT, THE FOLLOWING THREE (3) COURSES AND DISTANCES:

1. SOUTH 88 DEG. 10 MIN. 19 SEC. EAST, A DISTANCE OF 36.72 TO A CAPPED 5/8 INCH IRON ROD SET FOR AN ANGLE POINT;

2. SOUTH 24 DEG. 09 MIN. 44 SEC. EAST, A DISTANCE OF 61.17 TO A CAPPED 5/8 INCH IRON ROD SET FOR AN INTERIOR CORNER;

PHASE 2

TEXAS STATE PLANE COORDINATE SYSTEM, SOUTH CENTRAL ZONE (NAD 83):

HEREIN DESCRIBED TRACT;

A TRACT OR PARCEL CONTAINING 0.1155 ACRES OR 5,030 SQUARE FEET OF LAND BEING

SITUATED IN THE J. AUSTIN SURVEY, ABSTRACT NUMBER (NO.) 1, HARRIS COUNTY, TEXAS, BEING OUT OF AND PART OF A CALLED 0.7456 ACRE TRACT CONVEYED TO LITTLE WHITE

THENCE, SOUTH 24 DEG. 13 MIN. 52 SEC. EAST, ALONG THE SOUTHWEST LINE OF SAID

NORTH MAIN STREET, A DISTANCE OF 45.00 FEET TO A CAPPED 5/8 INCH IRON ROD STAMPED "WINDROSE" SET FOR THE SOUTHEAST CORNER OF THE HEREIN DESCRIBED TRACT;

THENCE, NORTH 65 DEG. 46 MIN. 21 SEC. EAST, ALONG THE SOUTHEAST LINE OF SAID 0.2972 ACRE TRACT, A DISTANCE OF 111.20 FEET TO THE POINT OF BEGINNING AND CONTAINING 0.1155 ACRES OR 5,030 SQUARE FEET OF LAND.

DESCRIPTION OF 0.1228 AC. / 5,347 SQ. FT.

TRACT OR PARCEL CONTAINING 0.1228 ACRES OR 5,347 SQUARE FEET OF LAND BEING

ALL OF A CALLED 5,320 SQUARE FEET OF LAND CONVEYED TO LITTLE WHITE OAK REAL

ESTATE HOLDINGS, LLP, AS RECORDED UNDER HARRIS COUNTY CLERK'S FILE (H.C.C.F.) NOS. 20150472218 SITUATED IN THE J. AUSTIN SURVEY, ABSTRACT NO. 1, HARRIS COUNTY, TEXAS, WITH SAID 0.1228 ACRE TRACT BEING MORE PARTICULARLY DESCRIBED BY METES AND BOUNDS AS FOLLOWS, WITH ALL BEARINGS BASED ON THE TEXAS STATE PLANE

BEGINNING AT A CAPPED 5/8 INCH IRON ROD SET ON THE SOUTHWEST RIGHT-OF-LINE (R.O.W.) OF NORTH MAIN STREET FOR THE NORTHEAST CORNER OF A TRACT OF LAND CONVEYED TO MARICELA FLORES AS RECORDED UNDER H.C.C.F. NO. 20100465829 AND THE SOUTHEAST CORNER OF THE HEREIN DESCRIBED TRACT;

COORDINATE SYSTEM, SOUTH CENTRAL ZONE (NAD 83):

DESCRIPTION OF 0.1155 AC. / 5,030 SQ. FT. DESCRIPTION OF 0.2488 AC. / 10,836 SQ. FT.

A TRACT OR PARCEL CONTAINING 0.2488 ACRES OR 10,836 SQUARE FEET OF LAND BEING ALL OF A TRACT OF LAND CONVEYED TO LITTLE WHITE OAK REAL ESTATE HOLDINGS, LLP, AS RECORDED UNDER HARRIS COUNTY CLERK'S FILE (H.C.C.F.) NOS. 20150298358 SITUATED IN THE J. AUSTIN SURVEY, ABSTRACT NO. 1, HARRIS COUNTY, TEXAS, WITH SAID 0.2488 ACRE TRACT BEING MORE PARTICULARLY DESCRIBED BY METES AND BOUNDS AS FOLLOWS, WITH ALL BEARINGS BASED ON THE TEXAS STATE PLANE COORDINATE SYSTEM, SOUTH CENTRAL ZONE (NAD 93); OAK REAL ESTATE HOLDINGS, LLP, AS RECORDED UNDER HARRIS COUNTY CLERK'S FILE (H.C.C.F.) NO. 20150287575, WITH SAID 0.1155 ACRE TRACT BEING MORE PARTICULARLY DESCRIBED BY METES AND BOUNDS AS FOLLOWS, WITH ALL BEARINGS BASED ON THE CENTRAL ZONE (NAD 83):

BEGINNING AT A CAPPED 5/8 INCH IRON ROD SET ON THE SOUTHWEST RIGHT-OF-LINE BEGINNING AT A CAPPED 5/8 INCH IRON ROD STAMPED "WINDROSE" SET ON THE (R.O.W.) OF NORTH MAIN STREET FOR THE SOUTHEAST CORNER OF A TRACT OF LAND CONVEYED TO MARICELA FLORES AS RECORDED UNDER H.C.C.F. NO. 20100465829 AND THE SOUTHWEST RIGHT-OF-WAY (R.O.W.) LINE OF NORTH MAIN STREET FOR THE SOUTHEAST CORNER OF A CALLED 0.2972 ACRE TRACT CONVEYED TO 412L CORPORATION, AS RECORDED UNDER H.C.C.F. NO. RP-2018-519016 AND THE NORTHEAST CORNER OF THE NORTHEAST CORNER OF THE HEREIN DESCRIBED TRACT;

> THENCE, SOUTH 24 DEG. 13 MIN. 43 SEC. WEST, ALONG THE SOUTHWEST R.O.W. LINE OF SAID NORTH MAIN, A DISTANCE OF 105.00 FEET TO A CAPPED 5/8 INCH IRON ROD STAMPED "WINDROSE" SET FOR THE NORTHEAST CORNER OF A CALLED 5,252.25 SQUARE FEET OF LAND CONVEYED TO ALIDA F. RODRIGUEZ, AS RECORDED UNDER H.C.C.F. NO. X288134 FOR THE SOUTHEAST CORNER OF THE HEREIN DESCRIBED TRACT;

THENCE, SOUTH 65 DEG. 31 MIN. 42 SEC. WEST, ALONG THE SOUTHEAST LINE OF SAID 0.7456 ACRE TRACT, A DISTANCE OF 111.20 FEET TO A CAPPED 5/8 INCH IRON ROD THENCE, SOUTH 65 DEG. 47 MIN. 17 SEC. WEST, ALONG THE NORTHWEST LINE OF SAID ALIDA F. RODRIGUEZ TRACT, A DISTANCE OF 103.20 FEET TO A CAPPED 5/8 INCH IRON ROD STAMPED "WINDROSE" SET FOR THE SOUTHWEST CORNER OF THE HEREIN DESCRIBED STAMPED "WINDROSE" SET ON THE NORTHEAST R.O.W. LINE OF KEENE STREET (PLATTED AS WEST MONTGOMERY STREET, 30 FOOT R.O.W.), AS RECORDED UNDER VOLUME (VOL.) 267, TRACT;

PAGE (PG.) 148, HARRIS COUNTY MAP RECORDS (H.C.M.R.) FOR THE SOUTHWEST CORNER OF THE HEREIN DESCRIBED TRACT; THENCE, NORTH 24 DEG. 13 MIN. 43 SEC. WEST, A DISTANCE OF 105.00 FEET TO A CAPPED 5/8 INCH IRON ROD SET FOR THE NORTHWEST CORNER OF THE HEREIN DESCRIBED THENCE, NORTH 24 DEG. 13 MIN. 41 SEC. WEST, ALONG THE NORTHEAST R.O.W. LINE OF SAID KEENE STREET AND THE NORTHEAST LINE OF A TRACT OF LAND CONVEYED TO LITTLE WHITE OAK REAL ESTATE HOLDINGS, LLP, AS RECORDED UNDER H.C.C.F. NO. TRAC

THENCE, NORTH 65 DEG. 47 MIN. 17 SEC. EAST, ALONG THE SOUTHEAST R.O.W. LINE OF SAID MARICELA FLORES TRACT, A DISTANCE OF 103.20 FEET TO THE POINT OF BEGINNING AND CONTAINING 0.2488 ACRES OR 157,627 SQUARE FEET OF LAND. RP-2018-81964, PASSING AT A DISTANCE OF 29.47 FEET A CAPPED 5/8 INCH IRON ROD STAMPED "WINDROSE" SET FOR THE NORTHEAST CORNER OF SAID KEENE STREET, AND CONTINUING FOR A TOTAL DISTANCE OF 45.47 FEET TO A CAPPED 5/8 INCH IRON STAMPED "WINDROSE" SET FOR THE SOUTHWEST CORNER OF SAID 0.2972 ACRE TRACT AND THE NORTHWEST CORNER OF THE HEREIN DESCRIBED TRACT;

DESCRIPTION OF 0.0915 AC. / 3,987 SQ. FT.

A TRACT OR PARCEL CONTAINING 0.0915 ACRES OR 3.987 SQUARE FEET OF LAND BEING SITUATED IN THE J. AUSTIN SURVEY, ABSTRACT NUMBER (NO.) 1, HARRIS COUNTY, TEXAS, BEING ALL OF A TRACT OF LAND CONVEYED TO LITTLE WHITE OAK REAL ESTATE HOLDINGS, LLP, AS RECORDED UNDER HARRIS COUNTY CLERK'S FILE (H.C.C.F.) NO. RP-2018-81964, AND BEING PART OF AND OUT OF A CALLED 0.7456 ACRE TRACT CONVEYED TO LITTLW WHITE OAK REAL ESTATE HOLDINGS, AS RECORDED UNDER H.C.C.F. NO. 20150287575, WITH SAID 0.0915 ACRE TRACT BEING MORE PARTICULARLY DESCRIBED BY METES AND BOUNDS AS FOLLOWS, WITH ALL BEARINGS BASED ON THE TEXAS STATE PLANE COORDINATE SYSTEM, SOUTH CENTRAL ZONE (NAD 83):

COMMENCING AT A CAPPED 5/8 INCH IRON ROD STAMPED "WINDROSE" SET ON THE NORTHWEST RIGHT-OF-WAY (R.O.W.) LINE OF BOUNDARY STREET (50 FOOT R.O.W.), AS RECORDED UNDER VOLUME (VOL.) 1, PAGE (PG.) 56, HARRIS COUNTY MAP RECORDS (H.C.M.R.) AND THE SOUTHWEST R.O.W. LINE OF KEENE STREET (PLATTED AS WEST MONTGOMERY STREET, 30 FOOT R.O.W.), AS RECORDED UNDER VOL. 267, PG. 148, H.C.M.R., FOR THE SOUTHEAST CORNER OF LOT 1, J.I. YOUNGER ADDITION, MAP OR PLAT THEREOF RECORDED UNDER VOL. 267, PG. 148, H.C.M.R.;

THENCE, SOUTH 24 DEG. 13 MIN. 41 SEC. EAST, ALONG THE NORTHEAST LINE OF LOTS 1–11 OF SAID J.I. ADDITION AND SOUTHWEST R.O.W. LINE OF SAID KEENE STREET, A DISTANCE OF 531.56 FEET TO A CAPPED 5/8 INCH IRON ROD STAMPED "WINDROSE" SET MARKING THE INTERSECTION OF THE NORTHWEST R.O.W. LINE OF SAID BOUNDARY STREET AND THE SOUTHWEST R.O.W. LINE OF SAID KEENE STREET FOR THE SOUTHEAST CORNER OF THE HEREIN DESCRIBED TRACT; THENCE, SOUTH 65 DEG. 47 MIN. 08 SEC. WEST, ALONG THE NORTHWEST R.O.W. LINE OF SAID BOUNDARY STREET, A DISTANCE OF 231.71 FEET TO THE POINT OF BEGINNING AND CONTAINING 2.855 ACRES OR 124,340 SQUARE FEET OF LAND.	I. NORTH 40 PEC. 13 MIR, 10 ZEC, 1421, A DETANCE OF 22.33 JO A CAMPED 5, 40 DETAND INCOMING TOORE OF THE HEEREN DESCRIBED TRACT. THE MORTHEAST CORRER OF THE HEEREN DESCRIBED TRACT. THE MORTHEAST CORRER OF THE HEEREN DESCRIBED TRACT. THE MORT HEAST CORRER OF THE HEEREN DESCRIBED TRACT. THE MORTHEAST CORRER OF THE HEEREN DESCRIPTION OF MORTHEAST CORRER OF THE HEREN DESCRIPTION OF MORTHEAST LIKE OF SAD CORRER OF THE HEEREN DESCRIPTION OF MORTHEAST CORRER OF THE HEREN DESCRIPTION OF MORTHEAST CORRER OF TH	BURVEYOR'S CERTIFICATION TY MARCHITE DAK APARTMENTS, LLC, A DELAWARE LIMITED LIABILITY COMPANY MERCIAL LLC, A DELAWARE LIMITED LIABILITY COMPANY ALAMO TITLE INSURANCE WARQUETTE LAND ADVISORS, LLC THIS IS TO CERTIFY THAT THIS MAP OR PLAT AND THE SURVEY ON WHICH IT IS BASED WERE MATA/NSPS LAND TITLE SURVEYS, JOINTLY ESTABLISHED AND ADOPTED BY ALTA AND NSPS, AND INCLUDES ITEMS 1, 2, 3, 4, 6a, 7a, 7b1, 7c, 8, 9, 11, 13, 14, 16, 17, 18, & 20 of TABLE A THEREOF. THE FIELD WORK WAS COMPLETED ON APRIL 1, 2020.
FLOOD INFORMATION	 And the construction of the construct	ATT Lisa M. DOBROWSKI Registered Professional Land Surveyor Texas Registration No. 6544 Lisa M. DOBROWSKI Registered Professional Land Surveyor Texas Registration No. 6544 Image: Comparison of Comparison o

SINGLE SHEET OF PLAIN COLORED PAPER

HARDY/NEAR NORTHSIDE REDEVELOPMENT AUTHORITY
TIRZ NUMBER TWENTY-ONE, CITY OF HOUSTON, TEXAS
CALENDAR YEAR 2021

Calendar Year	Board Meeting	Infrastructure	Parks
2021	Date	Committee	Committee
JANUARY	Monday, 25 th	Friday, 22 nd	
FEBRUARY	Break		Friday, 19 th
MARCH	Monday, 22 nd	Friday, 19 th	
APRIL	Break		Friday, 16 th
MAY	Monday, 24 th	Friday, May 21 st	
JUNE	Monday, 21 st		Friday, 18 th
JULY	Break	Friday, 16 th	
AUGUST	Break		Friday, 20 th
SEPTEMBER	Monday, 20 th	Friday, 17 th	
OCTOBER	Monday, 25 th		Friday, 15 th
NOVEMBER	Monday, 22 nd	Friday, 19 th	
DECEMBER	Break		Friday, 17 th
DECEMBER	Break		Friday, 17 ^m

- Board of Directors meetings will be held on the fourth Monday of the Month at 9:00 a.m., via Zoom.
- Infrastructure Committee meetings will be held on the third Friday of the Month at 3:00 p.m., both in person (as needed) at the Lindale Community Center and virtually via Zoom.
 - Infrastructure Committee activities will be driven by the adopted CIP, and ongoing Gauge Engineering study of Zone infrastructure, both existing conditions and future needs.
- Parks Committee will be held both in person on the third Friday of the month at 3:00 p.m. at the Lindale Community Center and virtually via Zoom.
 - Parks Committee activities will initially center around negotiations with METRO regarding certain identified Tracks of Land. Then transition into planning, programming and design as needed.

SINGLE SHEET OF PLAIN COLORED PAPER

Hardy/Near Northside Board of Directors Committee List January 20, 2021

Board Positions:

Ed Reyes – Chairman Jorge Bustamante – Vice Chairman Sylvia – Secretary Elia Quiles – Assistant Secretary Daniel Ortiz – Treasurer Fernando Zamarripa – Director Monte Large – Director

Executive Committee:

Ed Jorge Sylvia Daniel – alternate

Infrastructure Committee:

Jorge Daniel Monte Fernando – alternate

Parks Committee:

Daniel Sylvia Elia Ed – alternate

SINGLE SHEET OF PLAIN COLORED PAPER



Member Name:

Contract Type:

Member ID:

LIABILITY DECLARATIONS OF COVERAGE

Hardy/Near Northside RDA/TIRZ #21 6754 Liability Coverage Period: 12/01/2020 to 12/01/2021

GENERAL LIABILITY

Limits of Liability	:	\$	1,000,000	Each Occurrence
Sudden Events Involving Pollution	:	\$ \$	1,000,000 2,000,000	Each Occurrence Annual Aggregate
Deductible	:	\$	0	Each Occurrence
Billable Contribution	:	\$	269	Effective: 12/01/2020 Anniversary: 12/01/2021

LAW ENFORCEMENT LIABILITY

* * * * Coverage Not Selected * * * *

ERRORS & OMISSIONS LIA	BILITY			
Limits of Liability	: \$: \$		1,000,000 2,000,000	Each Wrongful Act Annual Aggregate
Deductible	: \$		1,000	Each Wrongful Act
Billable Contribution	: \$		648	Effective: 12/01/2020 Anniversary: 12/01/2021 Retroactive date: 11/20/2009
TOTAL CONTRIBUTION				
Total Billable Contribution	: \$	5	917	Contract Effective: 12/01/2020 Contract Anniversary: 12/01/2021

Coverage is continuous until cancelled. Contributions are subject to adjustment each year on the anniversary date based on updated exposure information and changes in rating.



Member Name:	Hardy/Near Northside RDA/TIRZ #21
Member ID:	6754
Contract Type:	Liability
Coverage Period:	12/01/2020 to 12/01/2021

AUTOMOBILE LIABILITY

Limits of Liability	: \$	1,000,000	Each Occurrence
Medical Payments Limit	: \$	25,000	Each person
Deductible	: \$	0	Each Occurrence
Billable Contribution	: \$	66	Effective : 12/01/2020 Anniversary : 12/01/2021

AUTOMOBILE PHYSICAL DAMAGE

* * * * Coverage Not Selected * * * *

AUTOMOBILE CATASTROPHE

		* *	* Coverage Not Sele	cted * * * *	
TOTAL CONTRIBUTION					
Total Billable Contribution	•	\$	66	Contract Effective: Contract Anniversary:	12/01/2020 12/01/2021

Coverage is continuous until cancelled. Contributions are subject to adjustment each year on the anniversary date based on updated exposure information and changes in rating.

* Automobile Physical Damage Each Occurrence Deductible does not apply to hail.



Member Name:HaMember ID:67Effective Date:12Anniversary Date:12Retroactive Date:10

Hardy/Near Northside RDA/TIRZ #21 6754 12/01/2020 12/01/2021 10/01/2016

	Aggregate Limit	Retention Each claim or loss
Tower I Aggregate Limit of Liability	\$1,000,000	
Information Security and Privacy Liability Aggregate Limit and Website Media Content Liability Aggregate Limit	\$1,000,000	\$0
Tower II Aggregate Limit of Liability & Coverage	\$100,000	
Aggregate Limit: All Damages, Expenses, Loss and Costs		2012 - Constanting (1997) - Constanting (1997)
Regulatory Defense and Penalties Aggregate Sublimit	\$25,000	\$0
PCI Fines, Expenses and Costs Aggregate Sublimit	\$10,000	\$0
Cyber Extortion Aggregate Sublimit	\$25,000	\$0
First Party Data Protection Aggregate Sublimit	\$20,000	\$0
First Party Network Business Interruption Aggregate Sublimit	\$20,000	\$5,000*
*The retention shall be the greater of: the amount of "Business Interruption Loss" during the 12 hour "waiting period" or the retention specified in the Declarations		
eCrime		
Fraudulent Instruction Aggregate Sublimit	\$25,000	\$2,500
Electronic Crime Aggregate Sublimit	\$25,000	\$2,500
Telecommunications Fraud Aggregate Sublimit	\$25,000	\$2,500
Tower III Maximum Notified Individuals Aggregate Limit of Coverage	10,000	
Notified Individuals Aggregate Limit	10,000	0 Notified Individuals
Tower IV Aggregate Limit of Coverage	\$50,000	
Breach Response: Legal Services, Computer Expert Services, Public Relations & Crisis Management Expenses Aggregate Limit	\$50,000	\$0
Billable Contribution:		Included
		moldded



Member Name: Member ID: Coverage Period: Hardy/Near Northside RDA/TIRZ #21 6754 12/01/2020 to 12/01/2021 Shown As of 10/12/2020

ID	Document Name	Revision Date
L201	Liability Declarations of Coverage	3/11/2004
L209	Automobile Declarations of Coverage	6/8/2006
X150	Schedule of Applicable Documents	6/1/2008
L105	Liability Schedule	5/15/1999
EL237	Prior Acts Coverage (entities without previous coverage)	8/31/2004
EL260	Liability Fund Concurrent Effective Date	10/31/2001
EL287	Hired Automobiles – Auto Physical Damage	4/29/2014
L200	Liability Coverage Document	10/01/2020



Member Name: Member ID: Coverage Period:

Hardy/Near Northside RDA/TIRZ #21 6754 12/01/2020 to 12/01/2021 Shown As of 10/12/2020

ID	Document Name	Revision Date
C100	Cyber Liability & Data Breach Response Declarations of Coverage	10/01/2020
X150	Schedule of Applicable Documents	6/1/2008
C500	Cyber Liability & Data Breach Response Coverage Document	10/01/2020

	POOL
	RISK P
	NTAL
	TIME
Ĺ	RGOVE
	INTE

Hardy/Near Northside RDA/TIRZ #21 Liability 12/01/2020 to 12/01/2021 6754

General Liability Line

Coverage Period:

Population:

Contract Type: Member ID:

Member Name:

Class Code 644101S	Classification Description Special District (2,501-250,000 Pop.) - Budget	Reported Exposure 9,250
Frrors and Omissions Liability Line		

ELLOIS AND OMISSIONS LIADINITY LINE

Reported Exposure
Classification Description E & O Liability - All Other
Class Code 00018

Notes Applicable to Fireworks and Special Events: Sponsored Only: The actual operation or display is performed by independent contractors. Primary Coverage: The actual operation or display is performed by your own employees or volunteers.

Texas Municipal League Intergovernmental Risk Pool 1821 Rutherford Lane, First Floor, Austin, Texas 78754 (512) 491-2300 I (800) 537-6655

PRIOR ACTS COVERAGE

This endorsement forms a part of the **Declarations** to which attached, effective on the inception date of the coverage unless otherwise stated herein, and modifies such coverage as is afforded by the provisions of the coverage shown below:

ERRORS & OMISSIONS LIABILITY

Member Name	:	Hardy/Near Northside RDA/TIRZ #21
Member ID	:	6754
Effective Date	:	12/01/2020

In accordance with Section V RETROACTIVE DATE, coverage is extended to apply to **wrongful acts** which occurred on or after the Retroactive Date of 11/20/2009, but before 12/01/2009, the initial effective date of uninterrupted Errors & Omissions Liability Coverage. The retroactive coverage provided by this endorsement does not apply to **wrongful acts** which, at the time of the initial coverage effective date shown above, were known to the **member** and likely to give rise to a **claim**.

Coverage provided by this endorsement shall be considered excess over any other valid and collectible insurance.

LIABILITY FUND CONCURRENT EFFECTIVE DATE

This endorsement forms a part of the **Declarations** to which attached, effective on the inception date of the coverage unless otherwise stated herein, and modifies such coverage as is afforded by the provisions of the coverage shown below:

Member Name	- 2	Hardy/Near Northside RDA/TIRZ #21
Member ID		6754
Effective Date		12/01/2020

This declaration page has been issued with a term other than the Fund Year (10-01 to 10-01) as defined in the Interlocal Agreement.

At the end of this term the Declarations of Coverage may be extended to the next 10-01 Fund Year date at the same rates as provided in this document, or lower, should the Fund Board of Directors approve a rate reduction.

Thereafter your Declarations of Coverage will have the same annual coverage dates as the Fund Year (10-01 to 10-01) at the rates in effect at that time.

HIRED AUTOMOBILES - AUTO PHYSICAL DAMAGE

This endorsement forms a part of the **Declarations** to which attached, effective on the inception date of the coverage unless otherwise stated herein, and modifies such coverage as is afforded by the provisions of the coverage shown below:

AUTOMOBILE LIABILITY

Member Name	1	Hardy/Near Northside RDA/TIRZ #21
Member ID	:	6754
Effective Date	:	12/01/2020

Hired Automobiles covered under the Automobile Liability coverage shall also be covered under the Automobile Physical Damage coverage, subject to a deductible of \$500 per occurrence.



Member Name: Member ID: Contract Type: Coverage Type: Coverage Period:

Hardy/Near Northside RDA/TIRZ #21 6754 Liability Liability Package 12/01/2020 to 12/01/2021

Limit Each				De	Deductible per Occurrence	ccurrence			
Occurrence	0	500	1,000	2,500	5,000	10,000	25,000	50,000	
300,000	219	ļ	201		174	156	126	100	
500,000	244		226		199		151	125	
1,000,000	269		251		224		176	150	
	294		276	263	249	231	201	175	
	319	<u>.</u>	301	288	274	256	226	200	
5,000,000	369		351	338	324	306	276	250	
10,000,000	494	482	476	463	449	431	401	375	

applies to all occurrence limits over 5 million. Contributions represented on the grid are annual contributions. Estimates based on simple proration for other than an Limit shown is each occurrence. Unless otherwise noted, annual aggregate limit is twice the each occurrence limit except limits over 5 million. 10 million aggregate annual term may vary from actual calculated contributions due to rounding.

Texas Municipal League Intergovernmental Risk Pool 1821 Rutherford Lane, First Floor, Austin, Texas 78754 (512) 491-2300 I (800) 537-6655



Errors & Omissions Liability Lh.../ & Deductible Options

Member Name: Member ID: Contract Type: Coverage Type: Coverage Period:

Hardy/Near Northside RDA/TIRZ #21 6754 Liability Liability Package 12/01/2020 to 12/01/2021

Limit Each			Deductibl	Deductible per Occurrence			
Occurrence	1,000	2,500	5,000	10,000	25,000	50,000	100,000
300,000	548	517		432	348	273	192
500,000		567	<u>.</u>	482	398	323	242
1,000,000	648	617		532	448		292
2,000,000	698	667		582	498	423	342
3,000,000	748	717		632	548	473	392
5,000,000	848	817	781	732	648	573	492
10,000,000	1,098	1,067	1,031	982	898	823	742

limit applies to all wrongful act limits over 5 million. Contributions represented on the grid are annual contributions. Estimates based on simple proration for other than Limit shown is each wrongful act. Unless otherwise noted, annual aggregate limit is twice the each wrongful act limit except limits over 5 million. 10 million aggregate an annual term may vary from actual calculated contributions due to rounding.

Texas Municipal League Intergovernmental Risk Pool 1821 Rutherford Lane, First Floor, Austin, Texas 78754 (512) 491-2300 I (800) 537-6655



Automobile Hired & Non-Owned Limit & Deductible Options

Member Name: Member ID: Contract Type: Coverage Type: Coverage Period: Hardy/Near Northside RDA/TIRZ #21 6754 Liability Liability Package 12/01/2020 to 12/01/2021

Limit Each	Limit Each Deductible per Occurrence						
Dccurrence	0	1,000	2,500	5,000	10,000	25,000	
300,000	63	58	54	50	45	36	
500,000	65	60	56	52	47	38	
1,000,000	66	61	57	53	48	39	
2,000,000	68	63	59	55	50	41	

Contributions represented on the grid are annual contributions. Estimates based on simple proration for other than an annual term may vary from actual calculated contributions due to rounding.